### NOTICE

A meeting of the City of Evansville Plan Commission will be held on the date and time stated below. Notice is further given that members of the City Council and Historic Preservation Commission may be in attendance. Requests for persons with disabilities who need assistance to participate in this meeting should be made by calling City Hall at (608)-882-2266 with as much notice as possible.

# City of Evansville **Plan Commission**Regular Meeting City Hall, 31 S Madison St., Evansville, WI 53536 Tuesday, January 3, 2023

### **AGENDA**

- 1. Call to Order
- 2. Roll Call
- 3. Motion to Approve Agenda
- 4. Motion to waive the reading of the minutes from the November 1, 2022 meeting and approve them as printed.
- 5. Civility Reminder
- 6. Citizen appearances other than agenda items listed
- 7. Action Items
  - A. Review and Action on Rezoning Application 2022-0293 on parcel 6-27-559.5051 (Lot 51, Westfield Meadows)
    - 1. Review Staff Report and Applicant Comments
    - 2. Public Hearing
    - 3. Plan Commissioner Questions and Comments
    - 4. Motion with Conditions
  - B. Public Hearing and Review of Zoning Map Amendment Application 2022-0283 to rezone parcel 6-27-589 (469-471 E Main St)
    - 1. Review Staff Report and Applicant Comments
    - 2. Public Hearing
    - 3. Plan Commissioner Questions and Comments
    - 4. Motion with Conditions
  - C. Review of Site Plan Application 2022-0184 for TDS Vertiv Cabinet on parcel 6-27-959.A3 (715 Brown School Road)
    - 1. Review Staff Memo and Applicant Comments
    - 2. Plan Commissioner Questions and Comments
    - 3. Motion with Conditions
  - D. Review of Site Plan Application 2022-0185 for AP24 on parcel 6-27-5882B (City Yard Waste Site Water Street)
    - 1. Review Staff Memo and Applicant Comments

- 2. Plan Commissioner Questions and Comments
- 3. Motion with Conditions
- 8. Discussion Items
- 9. Community Development Report
  - A. 2023 Meeting Schedule
- 10. Upcoming Meetings
  - A. Committee of the Whole: Saturday, January 21, 2023
  - B. Regular Plan Commission Meeting: Tuesday, February 7, 2023 at 6:00pm
- 11. Motion to Adjourn

### City of Evansville Plan Commission Regular Meeting Tuesday, November 1, 2022, 6:00 p.m.

### **MINUTES**

- 1. Call to Order at 6:00pm.
- 2. Roll Call:

Members	Present/A bsent	Others Present
Mayor Dianne Duggan	P	Colette Spranger, Community Dev. Director
Alderperson Cory Neeley	Р	Tommy Hanna (applicant), Simon Hanna
Alderperson Susan Becker	A	Sue White (applicant)
Vacant	N/A	Corvan Neuenschwander (applicant)
John Gishnock	Р	Dennis Hughes (resident)
Mike Scarmon	Р	Paul and Kristi Jensen (resident)
Eric Klar	P	Shannon Arndt (resident)
		Derek Blume (resident)
		Dave Olsen (Town of Union)
		Alvin Francis (Town of Union)
		Jeff Garde (Combs and Associates)

- 3. Motion to approve the agenda, by Neeley, seconded by Klar. Approved unanimously
- 4. <u>Motion to waive the reading of the minutes from the October 4, 2022 meetings and approve them as printed, by Neeley, seconded by Klar. Approved unanimously.</u>

Bill Lathrop (Evansville Today)

5. Civility Reminder. Duggan noted the City's commitment to conducting meetings with cordiality.

### 6. Citizen appearances other than agenda items listed.

A. Dave Olsen and Alvin Francis from the Town of Union spoke to Plan Commission about a renewed interest in discussing a potential agreement between the Town and City, with a particular focus of opening up lands for residential development near and around Territorial Road, northeast of the City. Spranger added that Plan Commission had briefly discussed the issue in Spring 2022 as it updated its comprehensive plan. The City would likely need to convene a committee of the whole in order for full discussion of what would be at stake in the process. Spranger suggested that the process would benefit from having a knowledgeable third party act as mediator for this process, providing a neutral voice to aid the two communities in drafting such an agreement. A public hearing would be held as well. Neeley asked if the two communities would split costs for a mediator. Spranger replied that there would likely be an agreement drawn up to address costs. Francis ended the discussion by commenting on the reason the Town is now interested in pursuing an agreement. In the past twenty years, taxation has

changed such that some development has to happen in order for the Town to maintain its finances.

### 7. Action Items

A. Review and Action on Land Division Application 2022-0115 for a final CSM on parcel 6-27-485 located at 346/352 Lincoln Street.

B.

### 1. Review Staff Report and Applicant Comments.

Spranger reported that this was a final application for a preliminary CSM that the commission reviewed back in June. Minor edits were suggested by staff and the application is here tonight to receive its final approval from Plan Commission. The lot meets the dimensional requirements for the R-1 zoning district.

2. Plan Commissioner Questions and Comments None.

### 3. Motion with Conditions

Motion for Common Council to approve a certified survey map creating 3 residential lots from tax parcels 6-27-485 and 6-27-484, finding that the application is in the public interest and meets the objectives contained within Sections 110-230 and 110-102(g) of city ordinances, with two conditions:

- 1. The final CSM is recorded with Rock County Register of Deeds.
- 2. City Engineer approves utility connections and site grading.

Motion by Neeley, by Becker. Approved unanimously

C. Public Hearing and Review of Conditional Use Permit Application 2022-0275 for Indoor Commercial Entertainment use on parcel 6-27-624.1 located at 137 E. Main Street.

### 1. Review Staff Report and Applicant Comments.

The Applicant, Tommy Hanna, was present. Spranger has worked with him over the past month about what was necessary for him to open a café, serving sandwiches and ice cream in addition to coffee. A conditional use permit is needed for any indoor commercial entertainment use. The building is close to the regulated floodplain and part of the deck is in the floodplain, but Mr. Hanna does not anticipate making any changes that would necessitate a floodplain application. Spranger discussed the use of the deck for patrons. She believed it served the same purpose as a sidewalk café, as defined in the zoning code. In discussion with City Administrator Jason Sergeant, the point was made that sidewalk cafes are by definition in the right-of-way on the sidewalk. She is of the opinion, though, that there is no issue for patrons to use the deck to enjoy their purchases. The applicant will not be required to obtain an additional CUP for outdoor food and beverage service for the deck. If, however, the serving area is expanded to any of the yard areas, then the applicant would have to return for that additional CUP. Hanna introduced himself to the Commission, noting that he has been in the restaurant business for nearly 20 years.

### 2. Public Hearing

Public hearing opened at 6:20p.m. No public comments. Public hearing closed at 6:21 p.m.

### 3. Plan Commissioner Questions and Comments

Becker asked if the upstairs apartment was being used as an Airbnb. Hanna replied that it was listed but is currently being used as a short-term rental.

### 4. Motion with Conditions

Motion to approve a Conditional Use Permit for indoor commercial entertainment (café) per section 130-408 on parcel 6-27-624.1, located at 137 E. Main Street, finding that the benefits of the use outweigh any potential adverse impacts, and that the proposed use is consistent with the required standards and criteria for issuance of a CUP set forth in Section 130-104(3)(a) through (e) of the Zoning Ordinance, subject to the following conditions:

- 1. The business operator, now and in the future, shall comply with all provisions in the City's Zoning Code, as may be amended, related to indoor commercial entertainment uses (Section 130-408).
- 2. The parking requirements for this use in this location shall be waived.
- 3. Hours of operation shall be no earlier than 6am and no later than 11pm.
- 4. <u>The business operator shall obtain and maintain all City, state, and county permits and licenses as may be required.</u>
- 5. Any substantial changes to the business model, such as significant differences in hours of operation or type of business, shall require a review of the existing conditional use permit and the issuance of a new conditional use permit.
- 6. <u>A sign application and Certificate of Appropriateness approval, issued by the Historic Preservation Commission, is required for any planned signage related to the business.</u>
- 7. Outdoor commercial food and beverage service is not approved as part of this permit. A separate conditional use permit application and review is required.
- 8. Use cannot create a public nuisance as defined by local and state law.
- 9. The Conditional Use Permit is recorded with the Rock County Register of Deeds.

Motion by Becker, seconded by Neeley. Approved unanimously

# D. Review and Discussion of Land Division Application 2022-0276 on parcel 6-16-245, located at 7101 N Tolles Road in the Town of Porter.

### 1. Review Staff Memo

Spranger noted that this application provides a quick background on the issues raised by the Town of Union earlier in the meeting. The City defines four ways in which a landowner can divide land for residential use in the extraterritorial jurisdiction. One is that there must be at least 35 undeveloped acres remaining on the parent parcel following the land division and that the dwelling unit must already exist – new parcels with no development cannot be made in the ETJ for the intention of building a new home. Spranger stated that this CSM application met the City's requirements for a land division in the its extraterritorial jurisdiction.

### 2. Applicant Comments

None.

### 3. Plan Commissioner Questions and Comments

### 4. Motion with Conditions

Motion to recommend Common Council approve the creation of a 3.15 acre (2.9 acres excluding right-of-way) residential lot from parcel 6-16-245, a 78.07 lot zoned A-1 Exclusive Agriculture, located at 7101 North Tolles Road, Town of Porter, finding that the application is in the public interest and meets the objectives contained within Sections 110-230 and 110-102(g) of city ordinances, with the condition the final CSM is recorded with Rock County Register of Deeds, and that the application fulfills any other obligations set forth by the Town of Porter and Rock County.

Motion by Becker, seconded by Neeley. Approved unanimously

E. Review and Discussion of Land Division Application 2022-0275 on parcel 6-20-130, located at 9202 N Evansville Brooklyn Road in the Town of Union.

### 1. Review Staff Memo

Spranger summarized the report, stating that the application was extremely similar to the one that came before it.

### 2. Applicant Comments

Applicant not in attendance.

### 3. Plan Commissioner Questions and Comments

None.

### 4. Motion with Conditions

Motion to recommend Common Council approve the creation of a 3.0 residential lot from parcel 6-20-130, a 112 acre lot zoned A-1 Exclusive Agriculture, located at 9202 N.

Evansville-Brooklyn Road, Town of Union, finding that the application is in the public interest and meets the objectives contained within Sections 110-230 and 110-102(g) of city ordinances, with the condition the final CSM is recorded with Rock County Register of Deeds, and that the application fulfills any other obligations set forth by the Town of Union and Rock County.

Motion by Neeley, seconded by Klar. Approved unanimously

F. Public Hearing and Review of Zoning Map Amendment Application 2022-0274 to rezone Lot 170 Westfield Meadows First Addition on parcel 6-27-559.5170.

### 1. Review Staff Report and Applicant Comments

Spranger summarized the report. Applicant Sue White of Sienna Crest Assisted Living was present. The rezone is to enable an eventual assisted living/memory care facility. The first phases of building would be 20 assisted living rooms then 20 memory care beds, with the potential for senior apartments down the road. The rezone for Lot 170 is intended only for the memory care and assisted living developments. The site is currently B-1. The B-3 zoning district contains design standards for institutional residential uses like the one proposed.

Neeley asked what sort of strain would such a facility would have on emergency services, which currently operate at capacity. White replied that a similar development in Oregon generates 5 or so emergency calls per year. Their goal is to not use the emergency services unless absolutely necessary.

### 2. Public Hearing

Public hearing opened at 6:38p.m. Kristi Jensen is a nearby resident (South 7<sup>th</sup> Street) and is curious what the height of an eventual facility would be. White replied that the building will be fronting Porter Road and the goal is to make the building look like a big, one-story house. Limiting the facility to 20 beds keeps the building from looking too institutional. Jensen has heard multiple ideas for the lot behind her property, so was curious to hear what was eventually being developed. Another question was how close the building/facility would be to the walking path. Spranger said that such details weren't known at this time and would be made public when a site plan for the facility is review. Dennis Hughes, Badger Drive, was curious about the City's plan for building out Porter Road. Spranger replied that the improvements were negotiated through a developer's agreement and would be finished prior to a facility going in. Public hearing closed at 6:44 p.m.

### 3. Plan Commissioner Questions and Comments

### 4. Motion with Conditions

<u>Motion to recommend to Common Council approval of Ordinance 2022-13, Rezoning Territory from General Business District (B-1) to Community Business District (B-3).</u>

Motion by Neeley, seconded by Becker. Approved unanimously

- 8. Discussion Items
- 9. Community Development Report

### 10. Next Meeting Date:

- **A.** January 3, 2022 at 6:00 p.m.
- 11. Motion to Adjourn at 6:48p.m. by Neeley, seconded by Scarmon. Approved unanimously.



### APPLICATION FOR ZONING MAP AMENDMENT - STAFF REPORT

Application: RZ-2022 0292

**Applicant**: RM Berg General Contractors

Parcel 6-27-559.5051

**December 5, 2022** 

Prepared by: Colette Spranger, Community Development Director

Direct questions and comments to: colette.spranger@ci.evansville.wi.gov or 608-882-2263

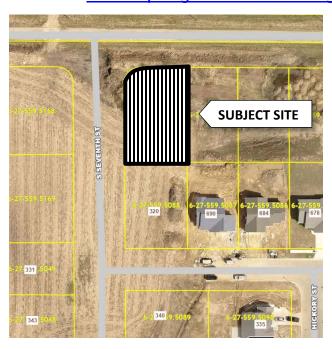


Figure 1 Approximate Location Map

Location: Lot 51, Westfield Meadows City of Evansville

**Description of request**: An application to rezone to the R-2 zoning district parcel 6-27-559.5051, Lot 51 of the Westfield Meadows subdivision.

The applicant intends to divide the parcel in two for a two-family twin residence in order to sell each unit separately. That will require a land division application which will be reviewed at a later date.

**Existing Zoning:** The lot is currently zoned R-1; two-family residences are a conditional use in the R-1. In this instance, the final plat of Westfield Meadows indicated the allowed location of two-family units directly on the plat (see Figure 2). This is an unusual practice and would no longer be allowed under the current version of the City's zoning ordinance. A rezoning is required because the landowner wants to sell the units separately. Two-family twin residences are not allowed in the R-1 zoning district.

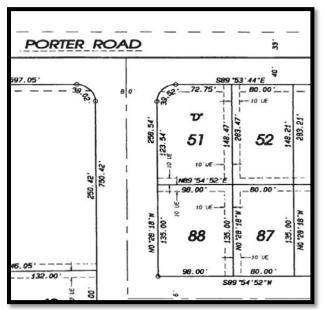


Figure 2: Final Plat of Westfield Meadows, with a "D" indicating Lot 67 could be a location for a duplex or two-family residence despite being zoned for R-1.

**Proposed Zoning:** Two-family twin residences with a zerolot line are allowed in the R-2 zoning district; therefore, the applicant is requesting that the existing parcel first be rezoned from R-1 to the R-2 zoning district. The rezoning must be approved before the lot can be separated.

Consistency with the City of Evansville
Comprehensive Plan and Municipal Code:
The proposed land uses are thoroughly
consistent with the Future Land Use Map of
the Comprehensive Plan. The proposal
complies with the design standards and
environmental considerations as set forth
in the Land Division and Zoning
Ordinances.

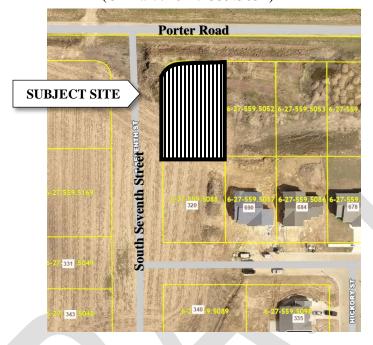
### **Plan Commission Recommended Motion:**

Motion to recommend Common Council approve Ordinance 2023-1, Rezoning Territory to Residential District Two (R-2).

# CITY OF EVANSVILLE ORDINANCE # 2023-1

# An Ordinance Rezoning Territory from Residential District 1 (R-1) to Residential District 2 (R-2)

(On Parcel 6-27-559.5051)



The Common Council of the City of Evansville, Rock County, Wisconsin, do ordain as follows:

**SECTION 1.** Zoning Classification. In accordance with Section 130-171 to 130-176, Evansville Municipal Code, Section 62.23(7)(d)2 of the Wisconsin State Statutes and upon recommendation of the Plan Commission and the findings of the Common Council that such zoning district change is in the best interest of the City, and all necessary notices having been given, and the required public hearing having been held, and the Plan Commission having made its recommendation of approval in writing to the Common Council, that the zoning classification of parcels be changed **from Residential District 1 (R-1) to Residential District 2 (R-2).** The areas to be rezoned are indicated on the map below:

**SECTION 2.** Zoning Map Amendment. The official zoning map, City of Evansville, Wisconsin, is hereby amended to show the territory described in Section 1 as to Residential District 2 (R-2).

**SECTION 3.** <u>Severability.</u> If any provision of this Ordinance is invalid or unconstitutional, or if the application of the Ordinance to any person or circumstances is invalid or unconstitutional, such invalidity or unconstitutionality shall not affect the other provisions or applications of this Ordinance which can be given effect without the invalid or unconstitutional provision or application.

**SECTION 4.** <u>Effective Date.</u> This Ordinance shall take effect upon its passage and publication as provided by law.

Passed and adopted this3 <sup>rd</sup> day of January, 2023.	
	Dianne C. Duggan, Mayor
ATTEST:	

Leah Hurtley, City Clerk

Introduced: 12/6/2022

Notices published: 11/16/2022, 11/23/2022

Public hearing held: 12/6/2022 Adopted: 1/3/2023

Published: (within 10 days of adoption)

Sponsor: This is ordinance was initiated by a landowner application for a zoning map amendment.

Drafted on 12/5/2022 by Colette Spranger, Community Development Director



### APPLICATION FOR REZONE - STAFF REPORT

Application No.: RZ-2022-0283

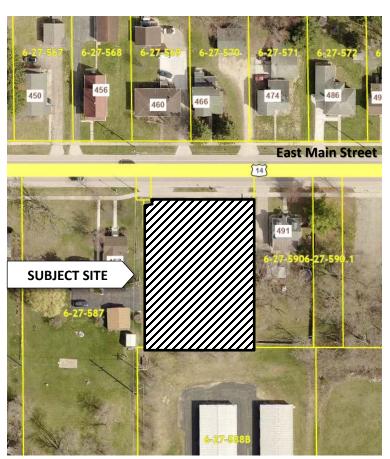
**Applicant** Mary Leeder, Molly Leeder

Parcels: 6-27-589

December 5, 2022

Prepared by: Colette Spranger, Community Development Director

Direct questions and comments to: <a href="mailto:colette.spranger@ci.evansville.wi.gov">colette.spranger@ci.evansville.wi.gov</a> or 608-882-2263



Location: 469/471 E Main Street

**Description of request:** An application to rezone parcel 6-27-589 has been submitted for consideration by the Plan Commission.

Existing and Proposed Zoning: The parcel is currently zoned B-1 Local Business District. The applicant proposes B-3 Community Business District. The applicants intend to relocate their Subway restaurant to this new location. The proposed new zoning will give the applicant to ability to apply for a conditional use permit to operate an In-Vehicle Sales or Service use for their drive-up window. Drive-up services are conditional uses in the B-3 and are not allowed uses in the B-1 zoning district.

In a pre-application meeting with City staff, it was discussed that the applicant would have a difficult time meeting the required vehicle stacking length of 100

feet for a drive-through. For that reason, the applicant will also be applying for a variance to make the case for an accommodation. Conditional use applications for the restaurant and drive-up window will answer further questions regarding traffic intensity and other site-related matters. Another public hearing will be held when those applications are received.

Consistency with the City of Evansville Comprehensive Plan and Municipal Code: The proposed land uses are thoroughly consistent with the Future Land Use Map of the Comprehensive Plan.

<u>Staff Recommended Motion:</u> Motion to recommend to Common Council approval of Ordinance 2023-2, Rezoning Territory from General Business District (B-1) to Community Business District (B-3).

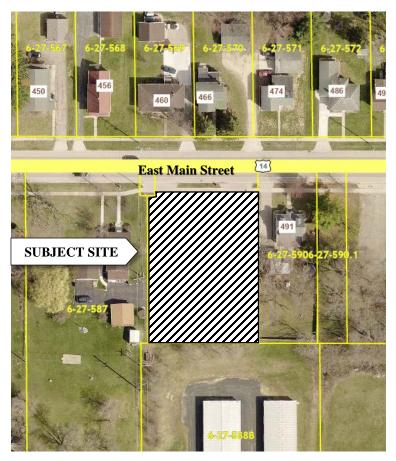
# CITY OF EVANSVILLE ORDINANCE # 2023-2

# An Ordinance Rezoning Territory from Local Business District (B-1) to Community Business District (B-3)

(On Parcel 6-27-589)

The Common Council of the City of Evansville, Rock County, Wisconsin, do ordain as follows:

**SECTION 1.** Zoning Classification. In accordance with Section 130-171 to 130-176, Evansville Municipal Code, Section 62.23(7)(d)2 of the Wisconsin State Statutes and upon recommendation of the Plan Commission and the findings of the Common Council that such zoning district change is in the best interest of the City, and all necessary notices having been given, and the required public hearing having been held, and the Plan Commission having made its recommendation of approval in writing to the Common Council, that the zoning classification of parcels be changed from Local Business District (B-1) to Community Business District (B-3). The areas to be rezoned are indicated on the map below:



**SECTION 2.** Zoning Map Amendment. The official zoning map, City of Evansville, Wisconsin, is hereby amended to show the territory described in Section 1 as Central Business District Three (B-3).

**SECTION 3.** <u>Severability.</u> If any provision of this Ordinance is invalid or unconstitutional, or if the application of the Ordinance to any person or circumstances is invalid or unconstitutional, such invalidity or unconstitutionality shall not affect the other provisions or applications of this Ordinance which can be given effect without the invalid or unconstitutional provision or application.

**SECTION 4.** <u>Effective Date.</u> This Ordinance shall take effect upon its passage and publication as provided by law.

Passed and adopted this3 <sup>rd</sup> day of January, 2023	3.
	Dianne C. Duggan, Mayor
ATTEST:	Leah Hurtley, City Clerk

Introduced: 12/06/2022

Notices published: 11/16/2022, 11/23/2022

Public hearing held: 12/06/2022 Adopted: 1/03/2023

Published: (within 10 days of adoption)

Sponsor: This is ordinance was initiated by a landowner application for a zoning map amendment.

Drafted on 12/5/2022 by Colette Spranger, Community Development Director

### STATE BAR OF WISCONSIN FORM 1 — 1982 WARRANTY DEED

THIS SPACE RESERVED FOR RECORDING DATA

This Deed, made between City of Evans a Municipal Corporation	ville,
andDwight.R. Redders.and.Gloria.J. Redde as.Survivorship Marital Property	rs, his wife,
Witnesseth, That the said Grantor, for a value	able consideration
conveys to Grantee the following described real estate inR. County, State of Wisconsin:	RETURN AND AND AND AND AND AND AND AND AND AN
Outlot two (2) of a Certified Sur September, 1993, in Volume 16, Pages 44 No. 1208962, being part of Outlot five Assessor's Plat of Evansville, Rock Cou	Tax Parcel No:vey Map recorded the 15th day of 4, 445, 446 & 447 of CSM as Document (5), Part 2 of sheet 7 of the
о	
Thisis not homestead property,	
Together with all and singular the hereditaments an And Grantor warrants that the title is good, indefeasible in fee simple a Zoning ordinances, building restriction:	and free and clear of encumbrances except
and general taxes for year of closing.  and will warrant and defend the same.	
Dated this day of	October , 19.93
Harlin W. Miller, Mayor "City of Evansville"	Robert E. Pottenberger (SEAL) Robert F. Pottenberger (SEAL) *Clerk/Treasurer, City of Evansville
* (SEAL)	* (SEAL)
AUTHENTICATION	ACKNOWLEDGMENT
Signature(s)	STATE OF WISCONSIN ss.
authenticated thisday of, 19	Personally came before me thisday of
* TITLE: MEMBER STATE BAR OF WISCONSIN	
(If not,authorized by § 706.06, Wis. Stats.)	to me known to be the person who executed the foregoing instrument and acknowledge the same.
THIS INSTRUMENT WAS DRAFTED BY	
Attorney Anthony C. Kraujalis 408 S. River St. Janesville, WI 53545	*
(Signatures may be authenticated or acknowledged. Both are not necessary.)	My Commission is permanent. (If not, state expiration date:

<sup>\*</sup>Names of persons signing in any capacity should be typed or printed below their signatures.

WISCONSIN REAL ESTATE TRANSFER RETURN — CONFIDENTIA	AL Submit all parts to Register of Deeds with document(s) to be recorded.
I. GRANTOR:	V. PHYSICAL DESCRIPTION AND PRIMARY USE
1. Name City of Evansville	15. Kind of property 16. Primary use
2. Address - New address if property transferred was primary residence	X Land only a. X Residential
31 S. Madison St.	Land and buildings X Single family/condominium
Evansville, WI 53536	Other (explain) Multi-family - # units
	17. Estimated land area and type Time share unit
3. Grantor is Individual Partnership Corporation X Other	a. Lot size 8.25 x 165 b. Commercial business use
	b TOTAL ACRES C Manufacturing
II. GRANTEE:	c. MFL / FC / WTL acres d Agricultural
4. Name Dwight & Gloria Redders	d. Ft. of water frontage Adjoining land within 3 miles? Yes No
5. Address	e. Other (explain)
457 E. Main St.	VI. TRANSFER
Evansville, WI 53536	18. Type of transfer: X Sale Gift Exchange Other (explain)
	10. Type of transfer. [22] date [2] diff. [2] Exertaings
6. Grantor /grantee related: X None Corp/Shareholder/Subsidiary Partnership	19. Ownership interest transferred: X Full Partial (explain)
Financial Family or Other; explain	20. Does the grantor retain any of the following rights? Life estate Easement
7. Send tax bill to: Name and address	21. Deed in satisfaction of original land contract? Dated?
Same as above	22. Points (prepaid interest) paid by seller \$ None
· ·	23. Value of personal property transferred but <b>excluded</b> from (25) \$ None
A Company of the Comp	
III. ENERGY 8. Is this property subject to the Rental Weatherization Standards, ILHR67?	24. Value of property exempt from local property tax included on (25) \$ None  VII. COMPUTATION OF FEE OR STATEMENT OF EXEMPTION
Yes X No Exclusion code 7 If W-11, explain	VII. CUMPUTATION OF FEE OR STATEMENT OF EXEMPTION
IV. PROPERTY TRANSFERRED	25 Total value of REAL ESTATE transferred \$ 500.00
9. X City Village Town <u>Evansville</u>	20. 10 ta. 10.00
County Rock	Lo. Hallow to the (interest)
10. Street address	27. TRANSFER EXEMPTION NUMBER, sec. 77.25
11. Tax parcel number	
12. Lot no.(s) Blk. no.(s)	28. Grantee's financing obtained from a. Seller
Plat name	If box a or b is checked, b. Assumed existing financing
13. Section Township Range	complete Part VIII - c. Financial institution / Other 3rd party
14. Legal Description metes and bounds: (attach 4 copies if necessary)	d. 🔀 No financing involved
14. Legal Description Thetes and bounds. (attach 4 copies in necessary)	
Outlot two (2) of a Certified Surv	ev Man recorded the 15th day of
September, 1993, in Volume 16, Pages 444,	
No. 1208962, being part of Outlot five (5)	
Assessor's Plat of Evansville, Rock County	
	, WISCONSIN.
VIII. FINANCING TERMS (FOR SELLER/ASSUMED FINANCED TRANSACTIONS	ONLY)
29. Total down payment \$ (Line 29 = Line 25 minus Lin	es 30a, b and c excluding payments for personal property)
30. Amount of mortgage/land 31. Interest 32. Principal and interest	33. Frequency 34. Length of 35. Date of any lump sum 36. Amount of lump
contract at purchase rate (stated) paid per payment	of pymts contract (balloon) payments sum
a.\$% \$	
h \$ % \$	
c. \$% \$	\$
37. If the dollar amount paid per payment (32) is scheduled to change (not as a result	of a change in the interest rate), fill in the line letter from above
Enter the date of change / / and the amount it will change	
IX. CERTIFICATION We declare under penalty of law, that this return has been exami	
SIGN Grantor orangent City of Evansville Grantor's social sectors Robert E. Poffenberger 39-6005445	urity number or FEIN Date Grantor's telephone number
SIGN Robert E. Poffenberger 39-6005445	
HERE Grantee or agent Dwight R. Redders Grantee's social sec	urity number or FEIN Date Grantee's telephone number
Durch R Redding	7: -22-/87 608 )882-5440
Print name and address of grantor's agent	Agent's telephone number
	( )
Document number Vol./Jac. Page/lm. [	Date recorded   Date and kind of conveyance   Conv. code
Document number Vol./Jac.   raye/iii.   L	1 2 3 4
FOR Parcel number	
ASSESSOR'S ASSMIT. Year 19	1 IGIU
IICE .	County Use
ONLY DES COM MEG AGR SAW FOR	Tax dist
1 2 3 4 5 6	Assmt. dist Reject



# City of Evansville

31 South Madison Street Evansville, Wisconsin 53536 (608) 882-4424

AM THE DULY THAT, CERTIFY HEREBY E. POFFENBERGER, I, ROBERT EVANSVILLE, OF' CITY THE OF CLERK QUALIFIED CITY APPOINTED AND AS SUCH OFFICIAL, CORPORATION, A MUNICIPAL WISCONSIN, OF SAID CITY. OF ALL PAPERS AND RECORDS LEGAL CUSTODIAN

I FURTHER CERTIFY THAT THE EVANSVILLE COMMON COUNCIL APPROVED THE FOLLOWING MOTION ON OCTOBER 12, 1993.

MOTION BY ALD. MARTIN, SECONDED BY ALD. SHORT TO APPROVE SALE TO DWIGHT R. & GLORIA J. REDDERS OF EXCESS RIGHT OF WAY LAND ADJOINING THEIR PROPERTY FOR \$500.00. MOTION CARRIED UNANIMOUSLY.

IN WITNESS WHEREOF, I HAVE HEREUNTO SET MY HAND AND THE SEAL OF SAID CITY AT THE CITY OF EVANSVILLE, WISCONSIN, THE 18TH DAY OF OCTOBER 1993.

ROBERT E. POFFENBERGER CITY CLERK/TREASURER



### SITE PLAN APPLICATION - STAFF REPORT

**Applicant: TDS Telecom (via Matthew Kinders)** 

Parcel 6-27-959.A3

December 5, 2022

Prepared by: Colette Spranger, Community Development Director Prepared for: City of Evansville Plan Commission

Location: 715 Brown School Road

**Description of request:** The applicant is seeking approval to install a Vertiv electric box within the side yard of the Boarders Inn and Suites at 715 Brown School Road. A Vertiv box "holds both DC distribution and fiber distribution in a single enclosure." The Vertiv box measures about 10' tall and the structure takes up approximately 82 square feet. The entire structure sits in the middle of a utility easement that measures 900 square feet. The purpose of the installation is part of TDS Telecom's plan to expand fiber internet service to the City of Evansville.

**Staff Analysis of Request**: Section 130-536 of the zoning code provides regulations for exterior communication devices. This site plan meets the City's requirements for such devices, namely that it sits outside a front or street yard, that the device is at least as far away from the property line as its maximum height. In order to mitigate the visual impact of the box within a commercial area, the City is asking for minimal landscaping to screen the box at the ground level.

<u>Required Plan Commission findings for Conditional Use Permit request</u>: Section 130-104 (3) of the Municipal Code, includes criteria that should be considered in making this decision:

- 1. Consistency of the use with the comprehensive plan. The proposed use in general and in this specific location is consistent with the city's comprehensive plan of November 2015.

  Staff Comment: The Comprehensive plan includes a goal of providing the City with infrastructure to meet the needs of a growing population.
- 2. Consistency with the City's zoning code, or any other plan, program, or ordinance. The proposed use in general and in this specific location is consistent with City's zoning code, or any other plan, program, or ordinance, whether adopted or under consideration pursuant to official notice of the city.

Staff comment: The proposed construction is consistent with the City's zoning code and other plans, programs, and ordinances.

3. **Effect on nearby property**. The use will not result in a substantial or undue adverse impact on nearby property, the character of the neighborhood, environmental factors, traffic factors, parking, public improvements, public property or rights-of-way, or other matters affecting the public health, safety, or general welfare, either as they now exist or as they may in the future be developed as a result of the implementation of the City's zoning code, the comprehensive plan, or any other plan, program, map, or ordinance adopted or under consideration pursuant to official notice by the city.

Staff Comment: No adverse effect is anticipated on nearby property. Proper landscaping should screen the cabinet from view.

- 4. **Appropriateness of use**. The use maintains the desired consistency of land uses, land use intensities, and land use impacts as related to the environs of the subject property.

  Staff Comment: The proposed use is consistent with the zoning code's requirements for exterior communication devices and with existing electric system boxes on the property.
- 5. **Utilities and public services**. The use will be adequately served by, and will not impose an undue burden on, any of the improvements, facilities, utilities, or services provided by the City or any other public agency serving the subject property.

  Staff Comment: the property is currently served by public utilities

**Required Plan Commission conclusion:** Section 130-104(3)(f) of the Municipal Code requires the Plan Commission to determine whether the potential public benefits of the site plan do or do not outweigh any and all potential adverse impacts. The proposed motion below states that benefits do in fact outweigh any and all potential adverse impacts. The commission can also choose to delay final approval subject to a public hearing.

Staff recommended motion: The Plan Commission approves the site for a Vertiv box as presented for 715 Brown School Road on parcel 6-27-959.A3, finding that the benefits of the use outweigh any potential adverse impacts, and that the proposed use is consistent with the required standards and criteria for issuance as set forth in Section 130-104(3)(a) through (e) of the Zoning Ordinance, subject to the following conditions: TDS Telecom to install three (3) evergreen trees on box's left, right, and rear sides within the utility easement.

# TDS Telecom

# Evansville, WI

SHEET INDEX - OVERALL					
SHEET NUMBER	SHEET NAME	REVISION REVISION DATE NUMBER		REVISION RESPONSIBILITY	
EA001	Title Sheet - Sheet Index				
EC101	Electrical Site Plan				
EP101	Container Details				

### **DESIGN PROFESSIONALS:**

ELECTRICAL ENGINEER OF RECORD
CHRIS CAMPFIELD | ELECTRICAL ENGINEER
FAITH TECHNOLOGIES
608.834.2797

PRIME DESIGN PROFESSIONAL
JON VETTER | PROJECT MANAGER
FAITH TECHNOLOGIES
608.472.2265

CONTRACTOR'S LICENSE NUMBER FAITH TECHNOLOGIES, INC LICENSE NUMBER 250064 EXPIRES: 06/30/2022

## DESIGN CRITERIA

1. TYPE OF BUILDING CONSTRUCTION:

SQUARE FOOTAGE: 82.00 SQ FT
 GROUP OR USE AND OCCUPANCY: TELECOMMUNICATIONS BUILDING, TYPE U OCCUPANCY
 OCCUPANT LOAD: 1
 ALLOWABLE AREA CALCULATIONS: N/A
 EXITING REQUIREMENTS: 1
 PLUMBING FIXTURES: N/A

VB PRECAST CONCRETE

8. FIRE SPRINKLERS: N/A
9. HEIGHT: 1 STORY, 10'H
10. LOCATION OF PROPERTY: EVANSVILLE, WI

### PROJECT SCOPE OF WORK FOR NEW TDS TELECOM BUILDING:

- 1. SUPPLY AND INSTALL PREMANUFACTURED TELECOM BUILDING ON NEW CONCRETE PAD.
- 2. COORDINATE WITH ELECTRICAL UTILITY COMPANY AND INSTALL NEW ELECTRICAL SERVICE.
- 3. SUPPLY AND INSTALL FIBER SLACK VAULTS.

22 Transport Ct.
Madison, WI 53704
(608) 834-6222 office

Evansville, WI

26/2022 EASEMENT SET

PROJECT NUMBER

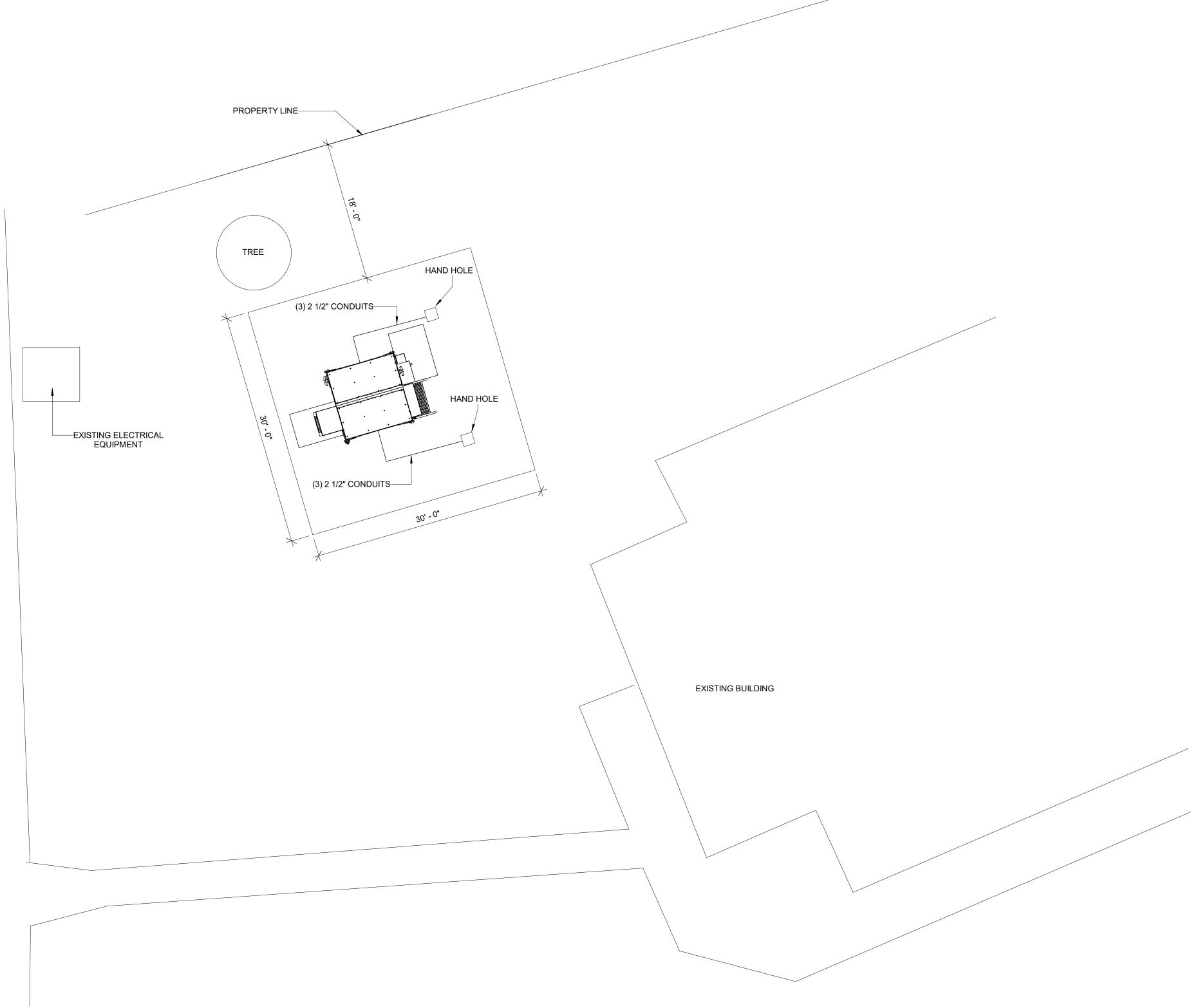
DRAWN BY: J.Morgan
DESIGNED BY: O.Burnikel
APPROVED BY:
DATE: 09/12/2022


SCALE:

SHEET

EA001

NONE





PROJECT NUMBER

DRAWN BY: J.Morgan DESIGNED BY: O.Burnikel APPROVED BY:

09/12/2022

SHEET

EC101

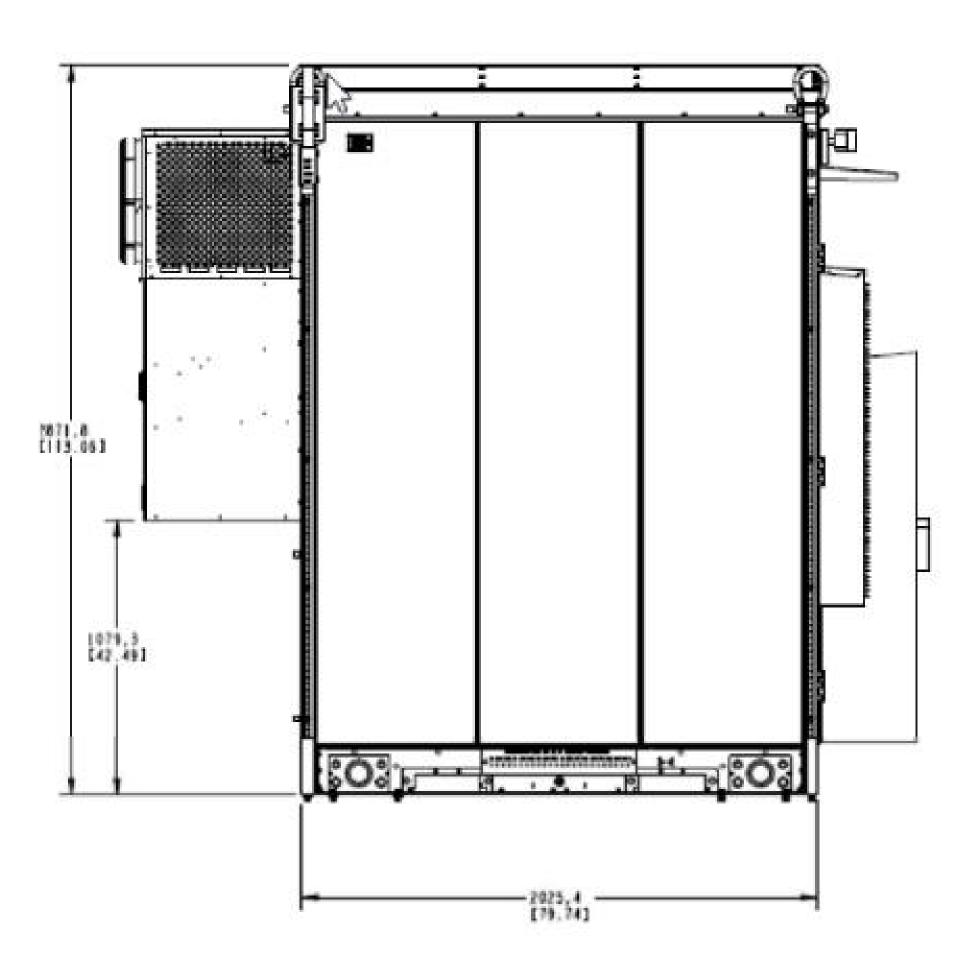
Electrical Site Plan

Scale: 1/8" = 1'-0"

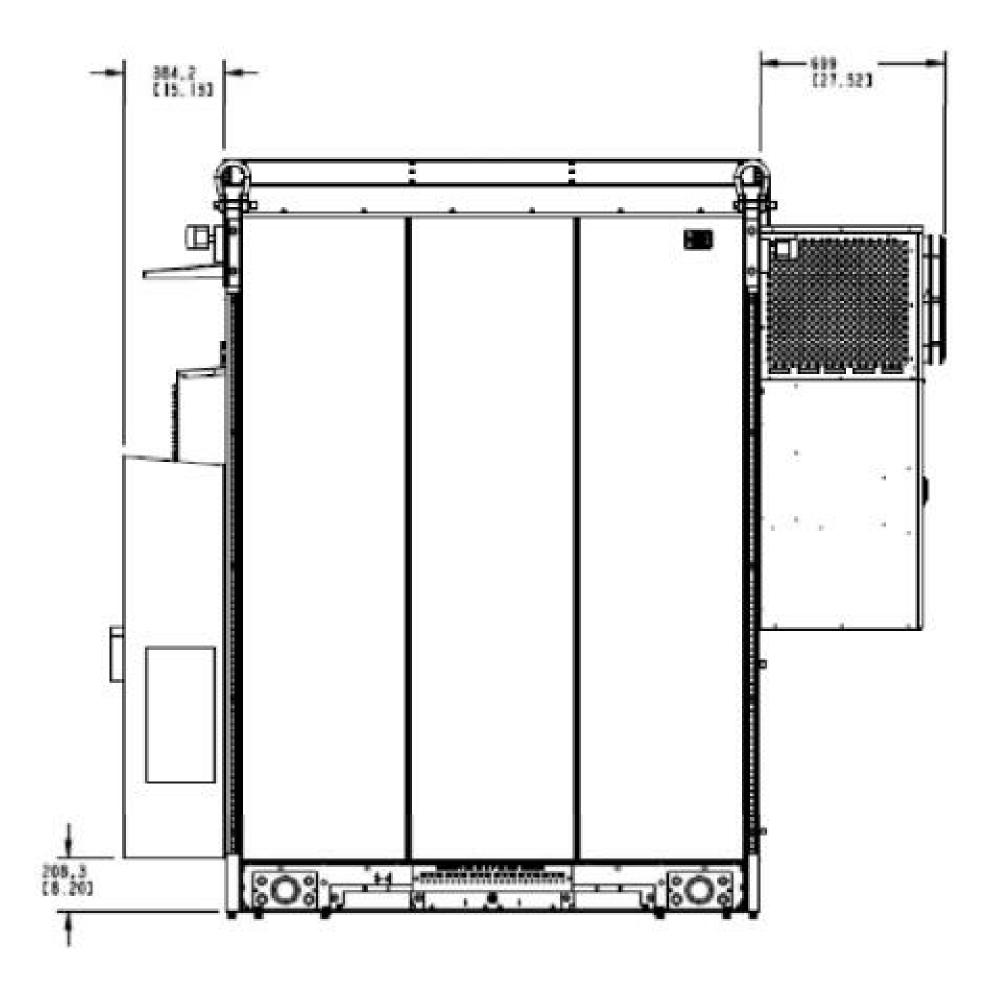
# Front View 86.50 Front Front

82.99 -

# Left Side View



# Right Side View





PROJECT NUMBER

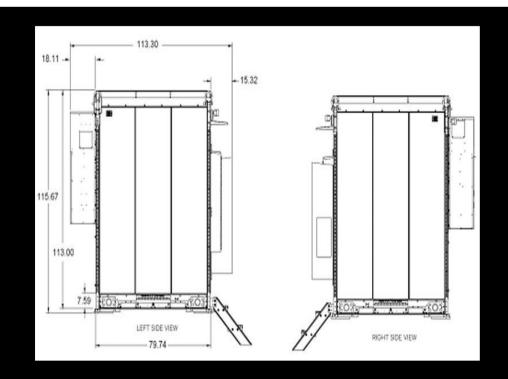
DRAWN BY: J.Morgan
DESIGNED BY: O.Burnikel

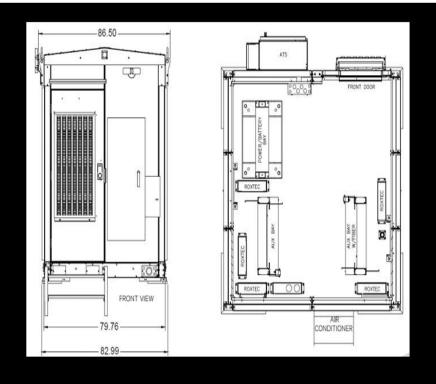
SHEET EP101

# Vertiv XTE











### SITE PLAN APPLICATION - STAFF REPORT

**Applicant: TDS Telecom (via Matthew Kinders)** 

Parcel 6-27-588.2B

December 29, 2022

Prepared by: Colette Spranger, Community Development Director Prepared for: City of Evansville Plan Commission

Location: City-Owned Yard Waste Drop Off Site

Description of request: The applicant is seeking approval to install a AP24 electric box at the cityowned Yard Waste site. This is a smaller electric box than the one proposed at 715 Brown School Road, measuring roughly 10 square feet in area and 5' in height. The entire structure sits in the middle of a utility easement that measures 225 square feet. The purpose of the installation is part of TDS Telecom's plan to expand fiber internet service to the City of Evansville.

Staff Analysis of Request: Section 130-536 of the zoning code provides regulations for exterior communication devices. This location meets those requirements.

Required Plan Commission findings for Conditional Use Permit request: Section 130-104 (3) of the Municipal Code, includes criteria that should be considered in making this decision:

- 1. Consistency of the use with the comprehensive plan. The proposed use in general and in this specific location is consistent with the city's comprehensive plan of November 2015. Staff Comment: The Comprehensive plan includes a goal of providing the City with infrastructure to meet the needs of a growing population.
- 2. Consistency with the City's zoning code, or any other plan, program, or ordinance. The proposed use in general and in this specific location is consistent with City's zoning code, or any other plan, program, or ordinance, whether adopted or under consideration pursuant to official notice of the city.

Staff comment: The location is thoroughly consistent with the City's zoning code.

3. **Effect on nearby property**. The use will not result in a substantial or undue adverse impact on nearby property, the character of the neighborhood, environmental factors, traffic factors, parking, public improvements, public property or rights-of-way, or other matters affecting the public health, safety, or general welfare, either as they now exist or as they may in the future be developed as a result of the implementation of the City's zoning code, the comprehensive plan, or any other plan, program, map, or ordinance adopted or under consideration pursuant to official notice by the city.

Staff Comment: No adverse impacts anticipated with this location.

4. Appropriateness of use. The use maintains the desired consistency of land uses, land use intensities, and land use impacts as related to the environs of the subject property.

Staff Comment: City staff feel this is an ideal location for the AP24 box.

5. Utilities and public services. The use will be adequately served by, and will not impose an undue burden on, any of the improvements, facilities, utilities, or services provided by the City or any other public agency serving the subject property.

Staff Comment: the property is currently served by public utilities

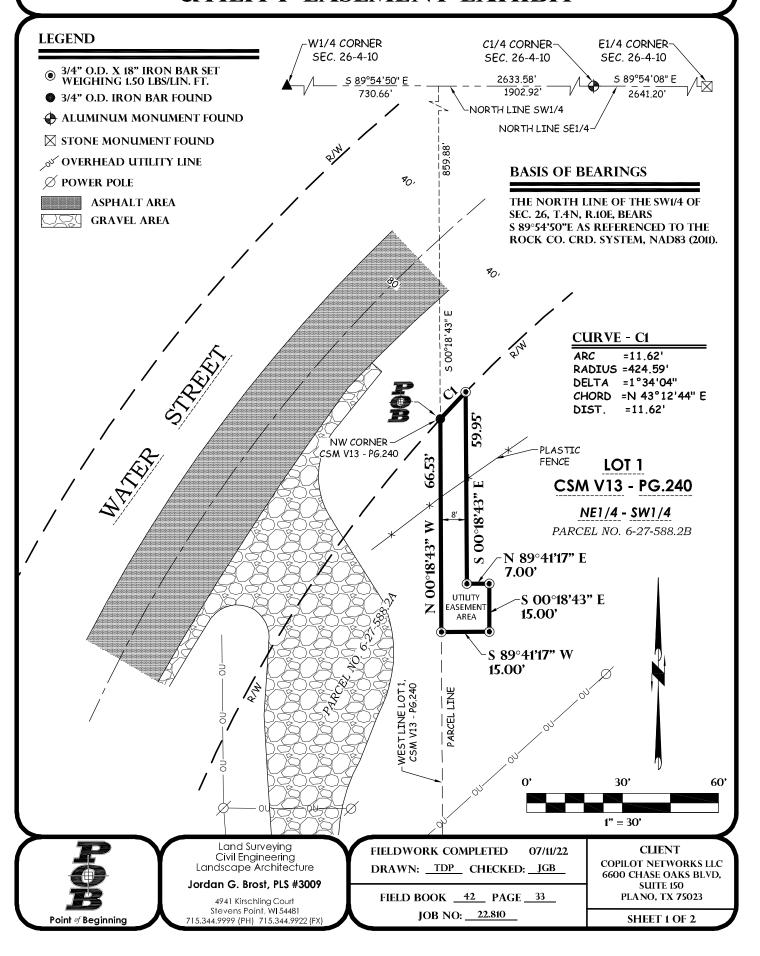
**Required Plan Commission conclusion:** Section 130-104(3)(f) of the Municipal Code requires the Plan Commission to determine whether the potential public benefits of the site plan do or do not outweigh any and all potential adverse impacts. The proposed motion below states that benefits do in fact outweigh any and all potential adverse impacts. The commission can also choose to delay final approval subject to a public hearing.

<u>Staff recommended motion:</u> The Plan Commission approves the site for a AP24 box as presented for the yard waste site on parcel 6-27-588.2B, finding that the benefits of the use outweigh any potential adverse impacts, and that the proposed use is consistent with the required standards and criteria for issuance as set forth in Section 130-104(3)(a) through (e) of the Zoning Ordinance.



Figure 1: Example of AP24 installed on another site.

### **UTILITY EASEMENT EXHIBIT**



### **UTILITY EASEMENT EXHIBIT**

### **Utility Easement Legal Description**

Being a part of Lot 1 of Rock County Certified Survey Map as recorded in Volume 13 of Certified Survey Maps, Pages 240-241, as Document No. 1071051, located in part of the Northeast 1/4 of the Southwest 1/4 of Section 26, Township 4 North, Range 10 East, City of Evansville, Rock County, Wisconsin, the easement area being more particularly described as follows;

Commencing at the West 1/4 corner of Section 26, Township 4 North, Range 10 East;

Thence S 89°54'50" E along the North line of the Southwest 1/4 of said Section 26, 730.66 feet;

Thence S 00°18'43" E, 859.88 feet to the South right-of-way line of Water Street, said point also being the Northwest corner of Lot 1 of Certified Survey Map as recorded in Volume 13 of Certified Survey Maps, Pages 240-241, as Document No. 1071051 and being the Point of Beginning (P.O.B.) of the easement area to be described;

Thence northeasterly 11.62 feet along the arc of a curve, along said South right-of-way line of Water Street, concave southeasterly, having a radius of 424.59 feet and whose long chord bears N 43°12'44" E, 11.62 feet:

Thence N 89°41'17" E, 7.00 feet;

Thence S 00°18'43" E, 15.00 feet;

Thence S 89°41'17" W, 15.00 feet to the West line of Lot 1 of Certified Survey Map as recorded in Volume 13 of Certified Survey Maps, Pages 240-241, as Document No. 1071051;

Thence N 00°18'43" W along the West line of said Lot 1, 66.53 feet to the Point of Beginning (P.O.B).

Containing 671 Square Feet (0.015 Acres).



Land Surveying Civil Engineering Landscape Architecture

Jordan G. Brost, PLS #3009

4941 Kirschling Court Stevens Point, WI 54481 715.344.9999 (PH) 715.344.9922 (FX) FIELDWORK COMPLETED 07/11/22
DRAWN: TDP CHECKED: JGB

FIELD BOOK <u>42</u> PAGE <u>33</u> JOB NO: <u>22.810</u> CLIENT
COPILOT NETWORKS LLC
6600 CHASE OAKS BLVD,
SUITE 150
PLANO, TX 75023

SHEET 2 OF 2

# **Evansville Plan Commission 2023 Meeting Dates**

Meetings held at City Hall, 31 S. Madison Street, at 6:00 PM

Dates and times subject to change

\_\_\_\_\_

### Tuesday, January 3, 2023

Applications must be completed for January Meeting by Wednesday, December 1, 2022

### Tuesday, February 7, 2023

Applications must be completed for February Meeting by Wednesday, January 11, 2023

### Tuesday, March 7, 2023

Applications must be completed for March Meeting by Wednesday, February 8, 2023

### Tuesday, April 4, 2023

Applications must be completed for April Meeting by Wednesday, March 8, 2023

### Tuesday, May 2, 2023

Applications must be completed for May Meeting by Wednesday, April 5, 2023

### Tuesday, June 6, 2023

Applications must be completed for June Meeting by Wednesday, May 10, 2023

### Wednesday, July 5, 2023

Applications must be completed for Meeting by Wednesday, June 7, 2023

### Tuesday, August 1, 2023

Applications must be completed for August Meeting by Wednesday, July 5, 2023

### Tuesday, September 5, 2023

Applications must be completed for September Meeting by Wednesday, August 9, 2023

### Tuesday, October 3, 2023

Applications must be completed for October Meeting by Wednesday, September 6, 2023

### Tuesday, November 7, 2023

Applications must be completed for November Meeting by Wednesday, October 11, 2023

### Tuesday, December 5, 2023

Applications must be completed for December Meeting by Wednesday, November 8, 2023