NOTICE

A meeting of the City of Evansville Plan Commission will be held on the date and time stated below. Notice is further given that members of the City Council and Historic Preservation Commission may be in attendance. Requests for persons with disabilities who need assistance to participate in this meeting should be made by calling City Hall at (608)-882-2266 with as much notice as possible.

City of Evansville **Plan Commission** Regular Meeting City Hall, 31 S Madison St., Evansville, WI 53536 Tuesday, June 7, 2022, 6:00 p.m.

AGENDA

- 1. Call to Order
- 2. Roll Call
- 3. Motion to Approve Agenda
- 4. Motion to waive the reading of the minutes from the May 3 and May 19, 2022 meeting and approve them as printed.
- 5. Civility Reminder
- 6. Citizen appearances other than agenda items listed
 - A. Morning Phillips Progress Update on Brown School Place
- 7. Action Items
 - A. Public Hearing and Review of Land Division Application LD-2022-0097 to create two lots from parcel 6-27-553.517 at 631/633 Locust Lane.
 - B. Motion to approve the final Certified Survey Map to create a two lots from parcels 6-27-553.517 at 631/633 Locust Lane, finding that the application is in the public interest and meets the objectives contained within Section 110-102(g) of city ordinances with the following conditions:
 - 1. Final CSM and Cross Access Maintenance Agreement is and filed with the Rock County Register of Deeds.
 - C. Public Hearing and Review of Land Division Application LD-2022-0114 to create two lots from parcel 6-27-553.507 at 636/638 Locust Lane.
 - D. Motion to approve the final Certified Survey Map to create a two lots from parcels 6-27-553.507 at 636/638 Locust Lane, finding that the application is in the public interest and meets the objectives contained within Section 110-102(g) of city ordinances with the following conditions:
 - 1. Final CSM and Cross Access Maintenance Agreement is and filed with the Rock County Register of Deeds.
 - E. Public Hearing and Review of Land Division Application LD-2022-0115 for a Preliminary CSM to create a new lot from parcels 6-27-485 and 6-27-484.
 - F. Motion to approve the Preliminary Certified Survey Map to create a new lot from parcels 6-27-485 and 6-27-484 located South Fourth Street, finding that the application is in the

-Mayor Dianne Duggan, Plan Commission Chair

public interest and meets the objectives contained within Section 110-102(g) of city ordinances with the following conditions:

- 1. Final CSM is approved by City and filed with the Rock County Register of Deeds.
- 2. City Engineer approves Utility connections and site grading
- G. Public Hearing and Review of Conditional Use Application CUP-2022-0117 to construct a new home in the Historic Conservation Overlay District on parcel 6-27-905 at 14 Railroad Street.
- H. Motion to approve issuance of a Conditional Use Permit for construction of a new structure on parcel 6-27-905, finding that the benefits of the use outweigh any potential adverse impacts, and that the proposed use is consistent with the required standards and criteria for issuance of a CUP set forth in Section 130-104(3)(a) through (e) of the Zoning Ordinance, subject to the following conditions:
 - 1. Any variation from plan commission approved plans including exterior materials. Building openings or general building form will require a new CUP approval.
- 8. Old Business
- 9. Community Development Report
- 10. Next Meeting Date:
 - A. July 5, 2022 at 6:00pm
- 11. Motion to Adjourn

City of Evansville Plan Commission Regular Meeting May 3, 2022, 6:00 p.m.

MINUTES

1. Call to Order at 6:06pm.

2. Roll Call:

Members	Present/Absent	Others Present
Mayor Dianne Duggan	Р	Colette Spranger, Community Development
		Director
Alderperson Cory Neeley	А	Ryan, Combs and Associates
Alderperson Susan	Р	
Becker		
Vacant	N/A	
John Gishnock	Р	
Mike Scarmon	Р	
Eric Klar	Р	

- 3. <u>Motion to approve the agenda</u>, by Gishnock, seconded by Becker. Approved unanimously
- 4. <u>Motion to waive the reading of the minutes from the April 4, 2022 meeting and approve them as</u> <u>printed</u>, by Becker, seconded by Gishnock. Approved unanimously.
- 5. Civility Reminder. Hurtley noted the City's commitment to conducting meetings with cordiality.
- 6. Citizen appearances other than agenda items listed.
- 7. Action Items
 - A. Public Hearing and Review of Land Division Application LD-2022-0077 for a lot line adjustment, transferring acreage from parcel 6-27-498 (125 Garfield Ave) to 6-27-445 (34 N Second St)
 - i. Review Staff Report and Applicant Comments

Applicant is seeking a transfer of land between parcels. Both land owners agree to the transfer. The change would make both lots compliant with municipal code and would make the lot shapes more standard as one is currently L-shaped.

ii. Public Hearing

Public hearing opened at 6:17 p.m. No public comments. Public hearing closed at 6:18 p.m.

iii. Plan Commissioner Questions and Comments

No further questions or comments.

iv. <u>Motion to Recommend a Lot Line Adjustment between Parcels 6-27-445 and 6-27-498</u> and create no new parcels, finding that the application is in the public interest and <u>meets the objectives contained within Section 110-102(g) of city ordinances, with the</u> <u>condition the applicant files the final Plat of Survey with the Rock County Register of</u> <u>Deeds.</u>

Motion by Becker, second by Klar. Approved unanimously.

B. Public Hearing and Review of Land Division Application LD-2022-0056 for a CSM to create separate lots for the two buildings on parcels 6-27-292 and 6-27-595.1

i. Review Staff Report and Applicant Comments

The applicant seeks to divide the two buildings into two separate lots in order to sell the property. The current lot does not meet municipal code but dividing the lot would likely create two lots that are both not in line with the code.

ii. Public Hearing

Public hearing opened at 6:22 p.m. No public comments. Public hearing closed at 6:23 p.m.

iii. Plan Commissioner Questions and Comments

- a. A commissioner asked what about the lot was non-compliant with zoning code. Spranger described that it mainly had to do with frontage and setbacks on the sides of the property, especially on lot 1.
- b. There were access concerns for the people in the duplex to the shared driveway.

iv. <u>Motion to recommend a preliminary certified survey map to combine and divide parcels</u> <u>6-27-595 and 6-27-595.1 into two lots located at 515 E Main Street, finding that the</u> <u>application is in the public interest and meets the objectives contained within Section</u> <u>110-102(g) of city ordinances, subject to the following conditions:</u>

- 1. <u>Applicant submits a final CSM prepared by a registered land surveyor that</u> <u>includes the requirements to Section 110-1010f the Municipal Code</u>
- a. <u>Adjust the front lot lines of proposed Lot 1 east two feet.</u>
- b. <u>Adjust the lot line between the two properties to maintain a 20' setback from</u> the duplex to the rear lot line. (See exhibit.)
- c. <u>Indicate location of and include "joint driveway access by other instrument"</u> on the CSM.
- 2. <u>The applicant submits a joint maintenance and cross access easement</u> <u>agreement, which will indicate standards and responsibilities for landscaping,</u> <u>lawn care, and snow removal in shared areas. This will also identify parking</u> and loading spaces for each lot within the existing parking lot.
- 3. The final CSM is recorded with Rock County Register of Deeds.

Motion by Becker, seconded by Scarmon. Approved unanimously

- C. Public Hearing and Review of Applications SP-2022-0067, CUP-2022-0080, and RZ-2022-0081 to rezone parcel 6-27-148 to B-3 Community Business, a conditional use permit for outdoor commercial food and beverage service, and a site plan for an outdoor entertainment area, located at 102 Maple Street (Creekside Place).
 - i. Review Staff Report and Applicant Comments
 - a. Spranger noted that the property is still zoned as industrial, outdoor food service requires a conditional use permit and is not allowable under the industrial zoning. There were portions of the original site plan at Creekside Place which were not done, Spranger noted that it wouldn't make sense to hold them to the original site plan due to the proposed patio area for the outdoor food and beverage use but there are walkways the city would like extended on the property.
 - b. The applicant agreed with the extended walkways and acknowledged the need for rezoning from the industrial use.
 - c. Spranger advised the rezoning had already gone to Common Council for the first reading.

ii. Public Hearing

- a. Public hearing opened at 6:50 p.m. Public comments were offered that someone was happy to see that the patio area would be closer to Creekside and that they were providing further possible uses for the space. It was also noted that people were having issues joining the meeting online, but phone access was working.
- b. The applicant noted they hoped for completion by August 1, 2022. Public hearing concluded 6:52 p.m.

iii. Plan Commission Questions and Comments

- iv. <u>The Plan Commission approves the site plan to expand an outdoor seating/dining area</u> <u>at Creekside Place and conditional use application to allow for an outdoor food and</u> <u>beverage service, on parcel 6-27-148 per sections 130-104 and 130-538 of the Municipal</u> <u>Code, and that the proposed use is consistent with the required standards and criteria of</u> <u>the Zoning Ordinance, and that the benefits in fact outweigh any and all potential</u> <u>adverse impacts, subject to the following conditions:</u>
 - 1. <u>Four street trees are planted in the Maple Street and Church Street terrace and</u> 400 points of landscaping added to the site no later than August 1st, 2022.
 - 2. <u>Minimum 5' wide walkway installed no later than August 1st, 2022 that</u> connects main entrance to public sidewalk at Church Street.
 - 3. <u>Applicant agrees to accommodate future city request for a trail easement along east property line, along Allen Creek.</u>
 - 4. Drainage, grading and lighting plans approved by City Engineer.
 - 5. <u>All exterior lighting is dark sky compliant.</u>
 - 6. Exterior events held no later than 9:30pm.
 - 7. <u>Use cannot create a public nuisance as defined by local and state law.</u>
 - 8. <u>Common Council approves rezone application RZ-2022-0081.</u>
 - 9. <u>Applicant applies for any appropriate building permits from the City building</u> <u>inspector once the site plan and conditional use are approved.</u>

Motion by Becker, seconded by Scarmon. Approved unanimously

i.

D. Public Hearing and Review of Applications LD-2022-0078 and RZ-2022-0079, to rezone parcel 6-27-580 to R-2 Residential District Two and divide the parcel into two residential lots.

i. Review Staff Report and Applicant Comments

- a. The application as submitted gives commission the opportunity to plan for future development of the Capstone Ridge subdivision. Public utilities are not available for this area at this time. Access to the property would be from Cemetery Road and would have a shared driveway. The residences being built would be duplexes with a potential for ten parcels on the lots.
- b. The applicant, Gishnock, is working with Magee construction to plan for what they would build on the lots.

ii. Public Hearing

Public hearing opened at 7:25 p.m.

Discussion was held regarding the recommended conditions regarding the motion as well as zoning issues and the septic systems on the property and the requirements for when public utility would be attached.

Public hearing closed at 7:42 p.m.

iii. Plan Commissioner Questions and Comments

The commission further discussed the conditions of approval and the future development of Exodus Pass and how much notice should be given before requiring connection to public utility.

- iv. <u>Motion to recommend a preliminary certified survey map to divide parcel 6-27-580 into</u> <u>four lots, finding that the application is in the public interest and meets the objectives</u> <u>contained within Section 110-102(g) of city ordinances, subject to the following</u> <u>conditions:</u>
- a. Common council approval of Ordinance 2022-08
- b. <u>Applicant submits a final certified survey map and application that includes the</u> requirements to Section 110-101of the Municipal Code.
- c. <u>The applicant submits a joint maintenance and cross access easement agreement for</u> the four newly-created lots and reserve road right-of-way for a future extension of <u>Exodus Pass.</u>
- d. <u>Private well and septic systems will be sited and will conform to standards set by the</u> <u>State of Wisconsin.</u>
- e. <u>One well and one septic system will be allowed per lot created by this CSM.</u>
- f. <u>Further division of any lot created by this CSM is contingent upon serviceability by</u> <u>City utilities. Future lots created will conform to the standards of the R-2 zoning</u> <u>district.</u>
- g. Future land divisions of these lots must show the building envelope of future dwelling units.
- h. Upon development of Exodus Pass:
 - i. <u>The City shall give the landowner 48 months notice to connect to City</u> <u>sanitary sewers. Upon abandonment of the septic system, the tanks shall be</u> <u>remediated per Sec 126-360 and 126-361 of the Municipal Code</u>

- ii. Landowner will release the right-of-way easement and joint access and maintenance agreement for any driveway serving the property.
- iii. The landowner will install sidewalks and driveways meeting the standards of the Municipal Code.
- i. <u>The final CSM is recorded with Rock County Register of Deeds.</u>

Motion by Becker, seconded by Scarmon. Approved unanimously.

- E. Discussion and Motion to Recommend to Common Concil Approval of an Ammendment to the Final Land Divider's Agreement for the Settler's Grove Subdivision.
 - i. Review Staff Report and Applicant Comments

Discussion was held regarding the potential for a recreational trail and connecting sidewalks, which are contingent on future development. Developers are requesting an extension to amend the land divider's agreement to a 2028 completion date.

ii. <u>Motion to Recommend to Common Council to Approve Amendment to the Final Land</u> <u>Divider's Agreement to Settler's Grove Subdivision.s</u>

Motion by Becker, seconded by Gishnock. Approved unanimously

8. Old Business

A. Update from Paulette Morning and Andy Phillips regarding Brown School Place. Spranger received an update on the outstanding items needed to complete the development. So far, the sidewalk easement has been recorded and the rest of the items are waiting on better weather. The developers have until July 1, 2022 to complete the outstanding items.

9. Discussion Items

A. Review of Comprehensive Plan Draft Chapters and Maps

10. Community Development Report

- A. Director's Report. Spranger gave the report.
 - i. Upcoming Maternity Leave and Possible Permit Moratorium
 - a. Permits usually processed by Spranger may be delayed 90 days until her return from leave, while trying to still be able to accommodate the community as well as possible by utilizing other city staff to make sure applications are complete and in compliance with code.

ii. Special Meeting to Review Comprehensive Plan

11. Next Meeting Date:

- A. Special Meeting May 19, 2022 at 6:00pm
- **B.** Regular Meeting June 7, 2022

12. <u>Motion to Adjourn</u> by Becker, seconded by Scarmon. Approved unanimously.

City of Evansville Plan Commission Regular Meeting May 3, 2022, 6:00 p.m.

MINUTES

1. Call to Order at 6:06pm.

2. Roll Call:

Members	Present/Absent	Others Present
Mayor Dianne Duggan	Р	Colette Spranger, Community Development
		Director
Alderperson Cory Neeley	Р	Jason Sergeant, City Administrator
Alderperson Susan	Р	
Becker		
Vacant	N/A	
John Gishnock	Р	
Mike Scarmon	Р	
Eric Klar	Р	

3. Motion to approve the agenda, by Neeley, seconded by Becker. Approved unanimously

4. Civility Reminder. Hurtley noted the City's commitment to conducting meetings with cordiality.

5. Citizen appearances other than agenda items listed.

6. Discussion Items

A. Review of Comprehensive Plan Draft Chapters

Spranger described and the commission discussed the results in the different chapters of the survey, the chapters are listed below.

- i. Issues/Opportunities
- ii. Economic Development
- iii. Housing
- iv. Transportation

B. Review of Future Land Use Map

The bulk of the meeting was spent discussing the results of the community survey and possible changes to the future land use map Ultimately, the commission decided to wait on making any major changes to the future land use map, citing a need for more information regarding land use demand and state statutes regarding boundary agreements.

7. Next Meeting Date:

Regular Meeting June 7, 2022

8. <u>Motion to Adjourn</u> by Gishnock, seconded by Klar. Approved unanimously.

Phillips-Morning Brown School Road Update 6/1/2022

	Item to be completed	Status of work	Comments
1	Easement for front sidewalk	Complete	City of Evansville received from Rock County on March 21, 2022
2	Stormwater pipe installed	Contractor finishing up	Work in progress
3	Stormwater pond extended	Contractor will be seeding the pond after work is finished	Work in progress
4	Dumpster enclosure		 Would like input from City/Plan Commission Understand that the site plan shows it in a different location Would like to put up a temporary enclosure to serve the site until the 3rd building can be completed.
5	Paint parking spots and place bump stops	Contractor will begin once curbs and ramp are complete	Waiting on curbs
6	Handicap ramp on commercial unit (east side of building)	Combs has staked grades and contractor will begin work this week (5/30/22)	Resident cars were parked where work was to take place – pushed back to 6/1 or 6/2
7	Curbs	Contractor to be there this week	See above
8	Landscaping commercial/industrial building	Contractor has started and is waiting for pond work to be completed.	Waiting on stormwater to be finished.

Original Letter and Attachments Sent by City (55 pages)



City of Evansville

www.ci.evansville.wi.gov 31 S Madison St PO Box 529 Evansville, WI 53536 (608) 882-2266

December 10, 2021

Paulette Morning and Andrew Phillips Morning-Phillips Investment Group LLC 7902 North County Road M Evansville, WI 53536

Re: Brown School Place / 781-785 Brown School Road

Dear Mr. Phillips and Mrs. Morning:

The City has reviewed the present conditions of the buildings on parcel 6-27-958.091A1, located at 781-785 Brown School Road, along with the site plan and conditional use permits granted to the development by the City of Evansville. The City has also reviewed the development agreement between the Phillips-Morning Investment Group LLC and the City of Evansville.

It has been found that there are a number of outstanding issues on site that have resulted in the developer being in default of the development agreement. <u>The following items need to be addressed by January 10,</u> 2022, if the Phillips-Morning Investment Group wishes to continue to receive funding through TID #9.

CUP-2018-09 – Mixed Commercial, Residential Building, Approved with Conditions by Plan Commission, October 1, 2018

- The sidewalk adjacent to the residential building was not installed as depicted and as approved. Currently the sidewalk falls outside public right-of-way.
- Curbing has not been installed on any perimeter of the parking lot as depicted in approved plans.
- The parking lot is incomplete. The approved site plan depicted a drive-thru lane and other driveway connections being installed to accommodate a third building and remaining parking stalls on the site.
- There is an insufficient amount of parking on site for the two buildings. The site plan approved with this Conditional Use Permit illustrated 21 marked stalls, 4 of which were to be ADA compliant. This was approved with the understanding, per the approved original site plan application, that the third building and remaining parking area was to be built a reasonable time after completion of the first two buildings:
 - Four parking stalls, including one accessible stall, are currently installed adjacent to the commercial/industrial building. These are all striped correctly on the pavement.
 - Per Article XI of the City Zoning Code, the <u>commercial/industrial building requires 9</u> parking stalls, plus one accessible parking space. The parking requirements are:
 - 1 stall per 1,000 square feet of industrial space.

- Adjacent to the residential/commercial building, 18 parking stalls, including 3 accessible stalls, were depicted on the site plan. 4 parking stalls and 2 accessible stalls were marked on the pavement. The remaining parking stalls need to be striped.
- Per Article XI of the City Zoning Code, the <u>residential/commercial building requires 25</u> <u>parking stalls</u>, plus one accessible parking spaces. The parking requirements are:
 - 2 stalls per 2-bedroom unit, 1.5 stalls per 1-bedroom or studio unit. Thus, 22 parking stalls are required for the residential component of this building.
 - 1 stall per 300 square feet of office space. Thus, 3 parking stalls are required for the commercial/office space on the east side of the building.
- Site plans depicted curb stops with the angled parking spaces along the south elevation and raised sidewalks on the east and west elevations, save for the accessible parking spaces. No curbs or curb stops were installed.
- A Concrete trash pad and dumpster enclosure was not installed.
- There are no dark-sky compliant light poles providing illumination to the parking areas, as depicted on the site plan and as required by the City's zoning code.
- The 98-foot long, 6-inch wide concrete wall with attached safety railing was not installed.
- Building elevations were altered during construction, and as a result only one of the four entrances to the building is ADA-accessible. Additionally, installed exterior lighting, doors, and trim do not match approved plans.
- The commercial component of this building is incomplete. The inside is unfinished and exterior dark-sky compliant light fixtures have not been installed.
- The doors installed are different from what was shown on the approved building plans.
- The landscape plan as submitted is incomplete. Street trees are missing, as well as landscaping around the commercial/industrial building.
- The location of the monument sign on site does not match what was shown on the site plan and no sign permit was applied for or issued for the existing sign.
- Per the Record of Decision recorded with this CUP, the commercial use of this building must be operational within 730 days of Plan Commission approval. That date was September 30, 2020.

CUP-2018-06 – Light Industrial Incidental to Sales

- The building is incomplete, with no separation between spaces intended for light industrial and commercial uses. There appear to be no utilities installed within the building. In short, the building is not ready for any tenant.
- The site plan shows an 8-foot high monument sign in the front yard nearest to Brown School Road. The monument sign is missing and will need a sign permit approved.
- Loading spaces are not properly marked on the pavement.
- Curbing has not been installed on any part of the site as indicated on the approved site plan.
- Per the Record of Decision recorded with this CUP, this use must be operational within 730 days of Plan Commission approval. That date was April 30, 2020.

SP-2018-01 – Site Plan

- The third building associated with this high-density, mixed-use site is not built.
- No stormwater management facilities appear to have been installed for this development.

- Additionally, a ditch within the right-of-way on USH 14 was to be relocated in order to accommodate development on this site. This was granted by WisDOT specifically for this development. The City made this request to WisDOT in good faith.
- The site lacks any erosion control or completed stormwater areas.

The Plan Commission, through conditional approvals on all three applications, approved this development. Each approval contained a condition that any variation from the plans would need to be approved by City staff or the Plan Commission.

The development agreement signed by Phillips-Morning Investment Group LLC and the City of Evansville stated that "There are improvements necessary within public infrastructure to maximize density. These improvements include stormwater diversion and detention for the proposed development, neighboring properties, and public right-of-way." Later on, the agreement states that the developer shall "construct all improvements as required by authoritative bodies such as but not limited to the City, Plan Commission, and State of Wisconsin."

The incomplete stormwater management system and unfinished nature of the site make it next to impossible for the third building proposed on site to ever be built; the density proposed by the uses on the site was a driving factor in the City granting the developer funding through TID #9. <u>As the development stands today, the City finds the Phillips-Morning Investment Group LLC in default of the Development Agreement regarding the development of parcel number 6-27-958.091A1. Per the agreement, the developer has thirty (30) days written notice of the right to cure this default.</u>

In addition to the loss of future TID funding, the City would like to remind the developer of the potential revocation of conditional use permits, and a clause in the Development Agreement that states the developer must <u>complete</u> two of the three buildings on or before December 31, 2023. Failing to construct the two buildings as described would then result in the developer being required to reimburse the City for all incentives received thus far.

The City of Evansville appreciates your prompt attention to this matter.

Regards,

Plan Commission of City of Evansville

Enclosures:

TIF Agreement (10/9/2018) Town and Country Engineering Letter (10/26/2021) SP-2018-01 Record of Decision CUP-2018-06 Record of Decision CUP-2018-09 Record of Decision

CC: Brian Berquist, City Engineer Mark Kopp, City Attorney Julie Roberts, City Treasurer Larry Schalk, City Building Inspector Jason Sergeant, City Administrator Colette Spranger, Community Development Director

DEVELOPMENT AGREEMENT DEVELOPMENT OF LOT 2 – Mixed Use Property

THIS AGREEMENT is approved this 9th day of October, 2018, by and between the City of Evansville and Phillips-Morning Investment Group LLC:

RECITALS

Phillips-Morning Investment Group LLC, ("DEVELOPER"), is a Wisconsin limited liability company;

The City of Evansville ("CITY") is a municipal corporation of Rock County, Wisconsin;

The DEVELOPER wishes to build mixed use residential-commercial buildings located on Lot 2 on Brown School Road identified as parcel number 6-27-958.091A1 ("PROPERTY");

The PROPERTY is zoned B-3, and the Plan Commission has approved a concept site plan. Final site plan and conditional use permit approval for the development of mixed use buildings on the PROPERTY is required;

The taxable value of Building #1(approximate 9,362 square feet of commercial/retail space) is estimated to be \$780,000;

The taxable value of Building #2 (approximate 6,000 square feet of commercial or residential space on the lower level and approximate 4,000 square feet or more residential space on the second level with a minimum of 3 residential units) is estimated to be \$979,000;

The taxable value of Building #3 (approximate 7,800 square feet of commercial/warehouse/light industrial space) is estimated to be \$340,600;

The taxable value of parking lot and site improvements is estimated to be \$40,000;

The taxable value of land improvements is estimated to be \$205,000;

The City has built in a contingency of 15% in the aggregate dollar amounts of allowable tax reimbursement due to any future mill rate or valuation increases.

There are improvements necessary within public infrastructure to maximize density. These improvements include stormwater diversion and detention for the proposed development, neighboring properties, and public right-of-way.

Minimum standards for on-site stormwater filtration serves the property solely and is not a public good or utility. Filtration construction and maintenance of on-site filtration must remain under the control and design of the developer and future property owners. Any

improvements to increase filtration or on-site detention greater than the proposed plan may be eligible for a stormwater credit per the City's stormwater credit manual.

Additional improvements to be reimbursed by the City to the developer include water and sewer connection capable of meeting potential growth in Building #3.

The Municipal Services Committee has met and agreed to waive the sewer connection fees as part of economic growth and encouraged density. Fee waiver shall apply to the first two buildings constructed.

Tax Incremental District No. 9 ("TID #9") is anticipated to be created by the CITY before September 30, 2018 as a Mixed Use District Overlay to assure a combination of industrial, commercial and residential;

NOW, THERFORE, in consideration of these recitals and the mutual covenants set forth below, the DEVELOPER and CITY mutually agree as follows:

DEVELOPMENT OF MIXED USE PROPERTY

DEVELOPER shall undertake the following:

- 1. Purchase the PROPERTY.
- Obtain final site plan and permit approval for the development of mixed use buildings on the PROPERTY.
- 3. Construct the first building before December 31, 2019.
- Construct the second building to ensure mixed use within the district, before December 31, 2023
- 5. Construct all improvements as required by authoritative bodies such as but not limited to the CITY, Plan Commission, and State of Wisconsin.
- 6. All plans shall be reviewed and approved by the CITY and all costs for the review shall be reimbursed by the DEVELOPER when the CITY submits an invoice. All invoices for reimbursement shall be sent to the DEVELOPER within 90 days of the CITY receiving the original invoice.
- Provide equitable opportunity for local contractors to compete for subcontracts in development.

TAX INCREMENT FUNDS

CITY shall provide to the DEVELOPER an annual reimbursement in the amount of 100% of the tax generated by the increment value of the PROPERTY, not to exceed \$240,000 in aggregate or until the 2033 taxable year annually, for the completion of Buildings #1.

CITY shall provide to the DEVELOPER an annual reimbursement in the amount of 100% of the tax generated by the increment value of the PROPERTY, not to exceed \$220,000 in aggregate or until the 2033 taxable year annually, for the completion of Building #2. Completion requires minimum of 3 residential units.

CITY shall provide to the DEVELOPER an annual reimbursement in the amount of 100% of the tax generated by the increment value of the PROPERTY, not to exceed \$320,000 in aggregate or until the 2033 taxable year annually, for the completion of Buildings #3.

CITY shall provide to the DEVELOPER site work and utility connections for stormwater, consisting of above ground or underground stormwater diversion, expansion of the detention basin if needed, initial grading work to remove drainage of Highway 14 off Developer's property and into the Right-of-Way or agreed drainage easements. This is an estimated cost of up to \$30,000 to be reimbursed by TID #9 to the Stormwater Fund when funds are available. This excludes any and all ownership or responsibility of filtration infrastructure by the City.

CITY shall provide to the DEVELOPER utility connections for water and sanitary sewer to Building #3. The City will reimburse costs for the installation of sewer and water connections that will be made pursuant to the city's standards, requirements, and direction for such infrastructure and for future expansion of Building #3. This is an estimated cost of up to \$15,000 to be reimbursed by TID #9 to the Sewer and Water Funds when funds are available.

Eligible infrastructure costs to be possibly reimbursed to the DEVELOPER for utility construction are engineering costs, materials and labor. All submissions are to be reviewed by the City Engineer to confirm that the reimbursement request is reasonable and accurate. The City will only reimburse what is deemed reasonable and accurate.

CITY shall waive the Sewer Connection Fees in an amount not to exceed \$23,400 for the first and second constructed buildings.

The DEVELOPER shall pay, when due, all taxes, reimbursements and assessments levied against the PROPERTY.

The DEVELOPER shall pay construction costs and shall submit reimbursement requests within 90 days of paying the invoice. Proof of payment shall be submitted with the reimbursement request.

The DEVELOPER must complete two of the three buildings on or before December 31, 2023. If the DEVELOPER fails to construct two of the three buildings as described, the DEVELOPER shall upon order of the CITY, reimburse all incentives to the CITY and all future incentives suspended.

This agreement is contingent upon the successful creation and establishment of TID #9 as shown in ATTACHMENT B.

This AGREEMENT shall be recorded with the Rock County Register of Deeds at the expense of the DEVELOPER immediately after signing and the DEVELOPER shall provide proof of such to the CITY.

I:\Economic Development\Development Agreements\Brown School Rd Mixed Use\Phillips-Morning Development Agreement 10-09-18.doc 3

Any alterations to this AGREEMENT, including but not limited to division of incentives with future property owners, shall be made through amendments submitted to the CITY in writing, approved by the governing body of the CITY, attached to this original AGREEMENT and recorded with Rock County Register of Deeds at the expense of the DEVELOPER. Proof of recording shall be provided to the CITY.

PERSONAL GUARANTEE

Each and every individual member of DEVELOPER shall be jointly and severally liable for each and every obligation imposed upon or undertaken by DEVELOPER under this AGREEMENT.

By signing this AGREEMENT, each principal officer of DEVELOPER hereby grants a personal guarantee to be responsible for the obligations and duties of the DEVELOPER under this AGREEMENT.

This AGREEMENT and PERSONAL GUARANTEE shall be applicable to and the responsibility of all future owners of the parcel or parcels if divided until the completion of this AGREEMENT.

EVENTS AND REMEDIES OF DEFAULT

In the event of default of any term, promise, covenant, condition or representation in this AGREEMENT, upon thirty (30) days written notice of the right to cure such default, the non-defaulting party may pursue any legal or administrative action which appears necessary or desirable to compel the defaulting party to comply with this AGREEMENT and/or to seek an award of monetary damages.

MISCELLANEOUS

Out of Pocket Expenses. In consideration of professional staff time necessary for CITY to prepare, assemble or analyze documents associated with the tax increment projections and preparation of this AGREEMENT, CITY may utilize tax incremental proceeds for expenses due to the use of professional staff, including, but not limited to, financial adviser, assessor, city engineer, and city attorney.

Captions. Any captions of the several parts of this AGREEMENT are inserted for convenience of reference only and shall be disregarded in construing or interpreting any of its provisions.

Severability. If any term of this AGREEMENT shall, for any reason and to any extent, be invalid or unenforceable, the remaining terms shall be in full force and effect.

Entire Agreement. This AGREEMENT contains all of the terms, promises, covenants, conditions and representations made or entered into by or between CITY and DEVELOPER and supersedes all prior discussions and agreements whether written or oral between the parties. This AGREEMENT constitutes the sole and entire AGREEMENT between CITY and DEVELOPER and may not be modified or amended unless set forth in writing and executed by CITY and DEVELOPER with the formalities hereof.

Status of City. Nothing herein shall be deemed to create or establish the CITY as a copartner or joint venturer with DEVELOPER in the design, construction, ownership or operation of the PROPERTY; nor shall the CITY be entitled to proceeds or revenues derived from the ownership or operation of the PROPERTY.

Good Faith. Any actions taken pursuant to this AGREEMENT will be measured by an implied covenant of good faith and fair dealing.

Indemnification of City. DEVELOPER shall defend and indemnify the CITY against any and all claims brought or actions filed against CITY or any of its officers, employees or agents for property damage, bodily injury, death or other actions arising out of or relating to the DEVELOPER'S work, obligations or actions under this AGREEMENT.

Assignment. DEVELOPER'S obligations under this AGREEMENT cannot be assigned without prior consent of CITY and such consent shall not be unreasonably withheld.

Notice. All notices, demands or consents provided for in this AGREEMENT shall be in writing and shall be delivered to the parties hereto by hand or by United States mail. All such communications shall be addressed at the following, or other such address as either may specify to the other in writing:

To DEVELOPER: Phillips-Morning Investment Group LLC 7902 North Country Rd M, Evansville, WI 53536

To CITY: Evansville City Administrator 31 S. Madison St. PO Box 76 Evansville, WI 53536

Binding Effect. This AGREEMENT shall be permanent and run with the PROPERTY, as described above, and the rights granted and responsibilities assumed thereby shall inure to, and be binding upon, the parties, their heirs, successors and assigns.

Law and Venue. This AGREEMENT shall be interpreted by the laws of the State of Wisconsin and venue for any dispute will be with the Rock County, Wisconsin Circuit Court.

.

SIGNATURES

IN WITNESS WHEREOF, the parties have caused this AGREEMENT to be executed on the date first above stated.

City of Evansville:

William C. Hurtley, Mayor

Walton, City Clerk

Phillips-Morning Investments LLC:

Andrew E. Phillips, Partner/owner

John W. Morning, Partner/owner

The obligations of the Developer stated above in this Development Agreement are hereby personally guaranteed by the undersigned, who state they fully understand and accept the responsibilities of the Developer.

Andrew E. Phillips, Partner/owner

John W. Morning, Partner/owner



October 26, 2021

Mr. Jason Sergeant City Administrator City of Evansville 31 South Madison Street Evansville, WI 53536

Subject: Brown School Place/Morning Ridge Retail Center site visit summary

Dear Jason:

As requested, we recently visited the site for the Brown School Place project, also known as the Morning Ridge Retail Center, located at 781/783 Brown School Road. As approved by plan commission, the site includes 3 buildings that utilize several shared parking areas.

Our visit was focused on the outside improvements, related to parking and landscaping. While much work has been done, including 2 buildings and some parking areas, there are several items that do not match with the approved plans, listed below:

- The approved landscaping plan covered the entire site. The current plantings do not meet the City requirements. The overall site required 67 trees and 79 large shrubs. There are currently just 34 trees and many grassy plants.
- The east-west sidewalk adjacent to Brownwood School Road appears to be constructed off of right-of-way. An easement should be provided for this, or the sidewalk relocated.
- Curbing was required along much of the parking lot perimeter, but is not completed.
- The dumpster enclosure has not been completed.
- The overall the number of parking stalls available does not appear to be sufficient for the existing buildings. The southern parking areas should be completed.
- Completion of the southern parking areas would also trigger the need for a planned stormwater management near the southwest corner of the site, along with rerouting of the existing stormwater ditch which was permitted by DOT during original project approvals.

Please feel free to contact us with any questions regarding our comments.

Very truly yours, TOWN & COUNTRY ENGINEERING, INC.

Bind Bern

Brian R. Berquist, P.E. President

cc: Mr. Chad Renly, City of Evansville (31 South Madison Street, Evansville, WI 53536)

BRB:brb J:\TCDead\Evansville\EV-56-M6 Brown School Place\Admin\Site Visit Summary Ltr.docx

RECORD OF DECISION SITE PLAN

NEW COMMERCIAL CONSTRUCTION

Morning Ridge Development

1. Date of Plan Commission Action: 5/1/2018

- **2.** Address of the Property: 777 to 797 Brown School Road, City of Evansville, County of Rock, State of Wisconsin
- 3. Parcel Numbers: 6-27-958.091A1

4. Legal Description:

PT NW1/4 SW1/4 CERTIFIED SURVEY MAP #1935946 VOL 34 PG 345-349 LOT 2 CITY OF EVANSVILLE, COUNTY OF ROCK, STATE OF WISCONSIN

- 5. Property Owner(s): PHILLIPS-MORNING INVESTMENT GROUP LLC
- 6. Document Prepared By: Jason Sergeant, City of Evansville Community Development Director
- **7.** Action of the Plan Commission: The Plan Commission approves the Site Plan for two commercial buildings on parcel 6-27-958.091A1 (Tax ID 222070001011). The Plan Commission has found that the benefits of the use outweigh any potential adverse impacts, and that the proposed use is consistent with the required standards and criteria for issuance of a Site Plan Approval set forth in Section 130-104 of the Zoning Ordinance. The Site Plan is approved subject to the following conditions:
 - 1) The business operator shall comply with all provisions in the city's zoning code, as may be amended, including conditional use regulations as per sections 130-408.
 - 2) Any substantial changes to the site plan or expected uses shall require a review of the existing conditional use permits and may require the application, fee, review and issuance of a new conditional use permit.
 - 3) The use shall not cause a public or private nuisance as defined by State law.
 - 4) Add coordinated screened trash enclosure for building 3
 - 5) use dark sky compliant fixtures for parking areas
 - Primary entrances on future Building 2 should be oriented towards Brown School Road

- 7) Submit revised landscape plan for staff approval to reflect entrances to Building 3 and 2.
- 8) storm water and grading plans submitted and approved by staff
- 8. Change of Ownership: This approval runs with the land and shall be transferred to subsequent property owners.
- **9. Authorization:** The Site Plan approval was approved by a unanimous vote of the members of the Plan Commission of the City of Evansville, Wisconsin at a meeting held on May 1, 2018.

APPROVED:

MAS

Jason Sergeant, Community Development Director

5/2/2018 Date

SITE PLAN APPLICATION

Evansville, Wisconsin Version: September 28, 2015

General instructions. Complete this application as it applies to your project and submit 12 copies to the City Clerk along with the required application fee Before you formally submit your application and fee, you may submit one copy to the Community	- Office Use Only -
Development Director, who will ensure it is complete. If you have any questions, contact the Community Development Director at 608 882 2285 or <u>jason.sergeant@ci evansville.wi.gov</u> You may download this file as a Microsoft Word file off of the City's website at: <u>www.ci.evansville.wi.gov</u>	Initial application fee \$300 Receipt number Date of pre-application meeting 1/20178
1. Applicant information Applicant name <u>MORNING RIDGE DEV.</u> Street address <u>790,2 N CTY M</u> City <u>EVANSVILLE</u> <u>VU</u> State and zip code <u>WI</u> <u>S3536</u>	Date of determination of completeness $\frac{4/28/18}{1.5}$ Name of zoning administrator <u>).5</u> Date of Plan Commission review <u>5/1/2018</u> Application number <u>5P-2018 cl</u>
Daytime telephone number $608 - 295 - 9447$ Fax number, if any E-mail, if any	*

Agent contact information. Include the names of agents, if any, that helped prepare this application including the supplemental information. Agents may include surveyors, engineers, landscape architects, architects, planners, and attorneys. 2.

	Agent 1	Agent 2	Agent 3
Name	JOHN MORNIN	16 COMBS & ASSOC	
Company			
Street address			
City			
State and zip code			
Daytime telephone number			
Fax number, if any			
E-mail, if any			

3. Subject property information

	11	-			
6-27-958 01	CA .	Note the parcel number can be found on the tax bill for the property or may be obtained from the City.			
B-4		Note: The zoning districts are listed below.			
Agricultural District	A				
Residential Districts	RR	LL-R12 LL-R15 R-1 R-2 R-3			
Business Districts	B-1	B-2 (B-3) B-4 B-5			
Planned Office District	0-1				
Industrial Districts	1-1	1-2 1-3			
	<u>B - 4</u> Agricultural District Residential Districts Business Districts Planned Office District	Agricultural District A Residential Districts RR Business Districts B-1 Planned Office District O-1			

5P-2018-01

SITE PLAN APPLICATION

Evansville, Wisconsin

v	ersion.	September	20,	2015

Total lot area		93,654	sq. fl.
Floor area	b	24,462	sq. ft.
Floor area ratio	(b/a)	26%	
Total impervious surface area	с.	72,181	sq. fl.
Parking lot area		40,178	sq fL
Impervious surface ratio	(c/a)	77%	
Landscaped area	d.	21,473	sq ft.
Landscape surface area ratio	(d/a)	23%	
Number of dwelling units		0	
Site density	(=/=)	0	dwalling units per acre
Estimated number of employees		35	
Estimated number of daily customers		150	
Estimated number of residents		0	
Peak hour traffic loads		Lunch,4pm-6pm	

5. Describe the proposed use.

Retail Building 1 = 9662 sf with (2) drive-thru windows Retail Building 2 = 6,000 sf (future) Showroom with limited production Building 3 = 7,800 sf w/ 1,300 sf (future growth) COMMERCIAL B - 3 BUSINESS USES

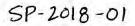
 Operating conditions. For non-residential uses, describe anticipated operating conditions (hours of operation, conditions that may affect surrounding properties, etc.)

ANTICIPATED HOURS OF OPERATION COULD BE FROM 7:00 AM - 11:00 PM DEPENDING ON THE TENANT. USES WOULD COMPLIMENT OTHER USES IN THE AREA.

SP-2018-01 SITE PLAN APPLICATION Evansville, Wisconsin Version: September 28, 2015 Potential nulsances. Describe any potential nuisances relating to street access, traffic visibility, parking, loading, exterior storage, exterior ighting, vibration, noise, air pollution, odor, electromagnetic radiation, glare and heat, fire and explosion, toxic or noxious materials, waste materials, drainage, and hazardous materials. NO AIR, ODOL, OR NOISE NUICANCES ARE ANTICIPATED. Potential expansion. If expansion of the building can be reasonably anticipated, describe the expansion Building 3 will have the capacity to expand 1,300sf Building 1 & 3 will be constructed in the first phase. Building 2 will be the 2rd phase of the project WHILE EXPANSION IS POSSIBLE NONE IS ANTICIPATED IN THE NEAR FUTURE. 9. Other Information. Provide any other information relating to the intended project and its relation to nearby properties I BELIEVE THE PROPOSED PROJECT WILL MAINTAIN OR ADD TO THE VALUS OF SURROUNDING PROPETIES AND WILL BE BENEFICIAL TO THE RESIDENTS OF EVANS VILLE. 10. Plans and drawings. Attach one copy of the following drawings and plans (11" x 17") to each application. In addition, provide 3 copies of each (24" x 36"). Attached?

	Signal Signal	Yes	No
Site plan	See the check list at the end of this application for those elements that should be shown.	Ø	
Landsceping plan	It should be at the same scale as the main plan, show the location of all required buffer and landscaping areas, and existing and proposed landscaping, fences, and berms	5	۵
Grading and erosion control plan	It should be at the same scale as the main plan, show existing and proposed grades, retention walls and related structures, and erosion control measures as may be needed to comply with City requirements	Ø	
Elevation drawing of new or remodeled building (s)	The drawings should show exterior treatments, materials, texture, color, and overall appearance. Perspective renderings of the proposed project and/or photos of similar structures may be submitted but not in lieu of adequate drawings showing the intended appearance of the building(s).	Æ	

 Location map. Attach a map (8 ½ " x 11") that shows the subject property and all parcels lying within 250 feet of the subject property. This map shall be reproducible with a photocopier, at a scale which is not less than one inch equals 600 feet. It shall include a graphic scale and a north arrow.



2018

SITE PLAN APPLICATION Evansville, Wisconsin Version September 28, 2015

12.	Appl	icant	certi	fication	į.

I certify that the application is true as of the date it was submitted to the City for review.

I understand that I may be charged additional fees (above and beyond the Initial application fee) consistent with the Municipal Code

Date

Applident Signature

The procedures and standards governing this application process are found in Chapter 130, Article 2, Division 8, of the Municipal Code. **Governing Regulations**

	and the second		lete ?
	and a state of the second state of the	Yes	No
e P	an Checklist	Π	
a.	an Checklist Title block with name, address, and phone and fax numbers of the current property owner and/or agents (developer architect, engineer, planner) for the project		
b.	Date of the original plan and the latest date of revision	П	
C.	North arrow and graphic scale (not smaller than one inch equals 100 feet)		
d.	Parcel number of the subject property		- 094
	Property lines and existing and proposed right-of-way lines, with bearings and distances clearly labeled		
e	Existing and proposed easement lines and dimensions with a key on the margin describing ownership and purpose		
g.	Required building setback lines		
9. h	Existing and proposed buildings, structures, and paved areas, including building entrances, walks, drives, decks, patios, fences, utility poles, drainage facilities, and walls		
1.	The location and dimension (cross section and entry throat) of all access points onto public streets		٥
<u>.</u> J.	The location and dimensions of on-site parking (and off-site parking provisions if they are to be employed), including a summary of the number of parking stalls provided versus required by this chapter		
k.	The location and dimension of all loading and service areas of the subject property		
1.	The location of all outdoor storage areas and the design of all screening devices	<u> </u>	
m.	The location, type, height, size, and lighting of all signage (existing and proposed)		
n .	The location, type, height, design/type, illumination power and orientation of all exterior lighting on the subject property, including clear demonstration of compliance with lighting requirements of the zoning code		
0.	The location and type of any permanently protected green space areas		
p.	The location of existing and proposed drainage facilities	۵	
a.	In the legend, data for the subject property as follows.		
÷			
	2. Floor area (square feet)		
). Floor area ratio		C
4	i. Impervious surface area (square feet)	П	Ē
1	i. Impervious surface ratio		
e	Building height (feet)		

FACT SHEET



RE: PDF For John Morning Brown School Rd Landscape plan

Richard Dolezal <RDolezal@destreearchitects.com> To: Jason Sergeant <jason.sergeant@ci.evansville.wi.gov> Cc: John Morning <johnmorning@charter.net> Fri, Apr 27, 2018 at 12:57 PM

Thank you for that.

Attached are the lights we are planning for the building.

Bldg 1 is the retail building along hwy 14

Bldg 2 is the future building along Brown school. Not address in anything we are sending you.

Bldg 3 is the building running along the outlet from Brown school Rd to Hwy 14.

The jpg is the light fixture from the neighboring building we are planning to match that fixture but see if there is an LED equal.

I'll be sending over the Arch. Site plan & ext elevations very soon.

Thanks,

Richard Dolezal

Destree Design Architects, Inc.

[Quoted text hidden]

3 attachments



DSCN2077.JPG 1170K


BLDG 3 LIGHT.pdf 675K

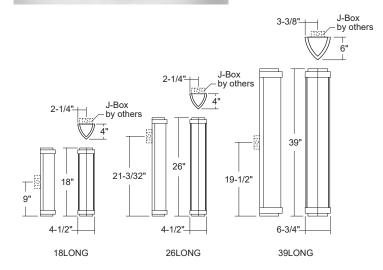
BLDG 1 WFE4913_ETRUSCAN_pdf.pdf











CATALOG NUMBER

Example: WFE4913 18LONG 1/27TT 120 OA LGP

Example:	mpie: wFE491318LONG1/2/11120 UA LGP							
Series		Length	Source	Voltage	Lens	Finish		
WFE4913	Etruscan Formations Series	18LONG 18 Inch Nominal Length	2/25T10 (2) 25w T10/Medium 1/27TT (1) 27w Twin Tube/2G11	120 120V 277 277V 347* 347V	OA Opal Acrylic FAH4 White Vein Hand Painted Faux Alabaster	LBP Light Bronze Paint LGP Light Gold Iridescent CPF* Custom Paint Finish		
		26LONG 26 Inch Nominal Length 3/25T10 (3) 25w T10//Medium 1/40TT (1) 40w Twin Tube/2G11 (1) 17w T8//Medium BiPin	1/40TT (1) 40w Twin Tube/2G11		FAH5 Antique Hand Painted Faux Alabaster (Beige) FAH6 Gray Vein Hand Painted Faux Alabaster	CMF* Custom Metal Finish		
		39LONG 39 Inch Nominal Length	4/25710 (4) 25w T10/Medium 2/39TT (2) 39w Twin Tube/2G11 1/25T8 (1) 25w T8/Medium BiPin 1/36T12H0 (1) 36w T12H0/Recessed D.C.		FAH7 Beige Vein Hand Painted Faux Alabaster			

	Describe Modification:	Notes	Weight	
Special MOD* Modification / Consult Eactory		 UL listed and cUL approved. Winona Lighting products are union made. Custom Sizes and Finishes available upon request. All Fluorescent fixtures available in 120V and 277V. 	2/25T10, 1/27TT-WFE4913-18LONG 3/25T10, 1/40TT, 1/17T8-WFE4913-26LONG 4/25T10, 2/39TT, 1/25T8-WFE4913-39LONG 1/36T12H0-WFE4913-39LONG	
Consult Factory		 Winona Lighting reserves the right to make design changes without prior notice. Lamps not included. *Available by modification only. Consult factory. 	Note: All wall mounts over 25lbs. require addit hanging support.	tional

Winona Lighting • 3760 West Fourth Street • Winona, MN 55987 • 800.328.5291 • www.winonalighting.com

SecurityBrands. © 2015 Acuity Brands Lighting, Inc. All Rights Reserved. "Winona" is a registered trademark of Acuity Brands Lighting. Products herein may be covered by one or more U.S. Patents and Patents Pending. Specifications subject to change without notice.

Warranty

1-year limited warranty. Complete warranty terms located at <u>www.acuitybrands.com/</u> CustomerResources/Terms_and_conditions.aspx

Actual performance may differ as a result of end-user environment and application.

DESCRIPTION

The Entri luminaires' family of modular faceplate designs provide a tasteful architectural statement equally suitable for indoor and outdoor environments. Available luminous faceplate window adds a signature look, while affording custom color capability.

Invue

Catalog #	Туре
Project	
Comments	Date
Prepared by	

SPECIFICATION FEATURES

Construction

HOUSING: One piece die-cast aluminum construction for precise tolerance control and repeatability in manufacturing. Accommodates either up or down mounting configurations with no modifications. Downlight and uplight lens' are impact resistant 5/32" thick tempered clear or frosted flat glass, sealed to the housing with high strength VHB adhesive tape and a continuous silicone bead gasket. Silicone wireway plug on housing back wall seals incoming electrical leads to prevent moisture and dust entry. FACEPLATE: One piece diecast aluminum faceplate utilizes a continuous silicone gasket to seal securely to housing. Side hinged faceplate swings open via release of one flush mount die-cast aluminum latch on housing side panel. Available luminous glass insert is .16" thick frosted glass, secured to back of faceplate with a continuous EPDM gasket. Available colored gel film secures behind glass.

Electrical

ELECTRICAL COMPONENTS: Ballast and related electrical componentry are heat sunk to the housing for cooler operation and prolonged life.

Optical

OPTICAL SYSTEMS: Choice of ten high efficiency optical systems constructed of premium 95% reflective anodized aluminum sheet, or bright specular anodized polished spun aluminum. Available distributions include Type III, Type III with 10% secondary glow, Type III with pencil secondary, Forward Throw, Forward Throw with 10% secondary glow, Forward Throw with pencil secondary, FX grazing optic, FXF 50% up/50% down grazing optic, Tight Spot, and 50% up/50% down Tight Spot. Optical segments are rigidly mounted inside a heavy wall aluminum housing for superior protection. All segment faces are clean of rivet heads, tabs, or other means of attachment which may cause streaking in the light distribution. All reflector modules feature quick disconnect wiring plugs. T6 Pulse Start Metal Halide lamps feature G12 lampholders, and Compact Fluorescent lamps feature GX24q-(3,4,5) 4-pin lampholders.

Mounting

Standard zinc plated attachment plate mounts directly to 4" J-Box. Fixture slides over mounting plate and is secured with two concealed stainless steel fasteners. Mounting plate features one-piece, EPDM gasket on back side of plate to firmly seal fixture to wall surface, forbidding entry of moisture and particulates. Optional mounting arrangements utilize a die-cast aluminum adapter box to allow for surface conduit wiring, and emergency battery pack capability.

Finish

Housing finished in a five-stage premium TGIC polyester powder coat paint, 2.5 mil nominal thickness for superior protection against fade and wear. Standard colors include black, bronze, grey, white, dark platinum and graphite metallic. RAL and custom color matches available. Consult your lighting representative at Eaton for more information.





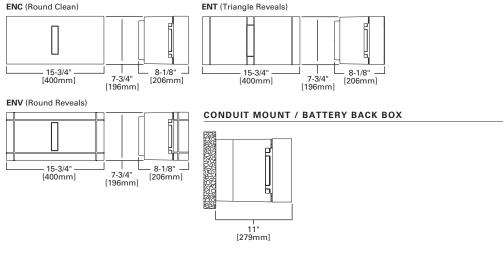


ENC/ENT/ENV ENTRI

26 - 250W Pulse Start Metal Halide Compact Fluorescent

ARCHITECTURAL WALL LUMINAIRE

ORDERING INFORMATION ENC (Round Clean)



CERTIFICATION DATA

IP66 Rated U.L. 1598 Listed CSA Listed 40°C Ambient Temperature Rating ISO 9001 Full Cutoff (In downlight only configurations with no faceplate window)

SHIPPING DATA Approximate Net Weight: 16 lbs. (7.3 kgs.)



TD514009EN 2015-05-28 12:50:34



ORDERING INFORMATION

Sample Number: ENC-150-MP-120-EB-3S-GM-LG-L

Product Family	Lamp Wattage	Lamp Type	Voltage ⁶	Ballast	Optical System		Color 11
ENC=Entri Round Clean ENT=Entri Triangle Reveals ENV=Entri Round Reveals	Pulse Start Metal Halide ¹ 39=39W 70=70W 100=100W 150=150W Compact Fluorescent ² 26=26W 32=32W 42=42W 52=(2) 52W ³ 57=57W ⁴ 64=(2) 32W ³ 84=(2) 42W ³	MP=Pulse Start Metal Halide CF=Compact Fluorescent ⁵	120=120V 208=208V 240=240V 277=277V 347=347V 480=480V DT=Dual-Tap wired 277V ⁹ MT=Multi-Tap wired 277V ⁹ TT=Triple-Tap wired 347V ⁹ UNV=120-277V Universal Electronic Ballast	MB=Magentic Ballast EB=Electronic Ballast ¹⁰	3SP=Type III with Pend FTG=Forward Throw, 9 10% Secondary 0 FTP=Forward Throw w	in, 10% Secondary Glow il Secondary 30% Main, 310w vith Pencil Secondary ic, 50% Up, 50% Down Up, 50% Down Secondary Glow	AP=Grey BZ=Bronze BK=Black DP=Dark Platinum GM=Graphite Metallic WH=White
Optional Luminous Faceplate Insert		Options (Add as Suffix)	Accessories (Order Separately) 19				
LG=Luminous Glass Insert LGO=Luminous Glass Insert LGR=Luminous Glass Insert LGB=Luminous Glass Insert LGG=Luminous Glass Insert	with Red Gel with Bright Blue Gel	F=Single Fuse (120, 277 d FF=Double Fuse (208, 24 DSAB=Dual Fluorescent QAB=Quartz Restrike Ad EMAB=Quartz Restrike w EM/SCAB=Quartz Emerg CF/EMAB=Emergency B PC=Button Type Photoco WG=Wire Guard ¹⁵ FRM=Frosted Main Flat (FRS=Frosted Secondary L=Lamp Included	0 or 480V. Specify Vol Swithing Control Ada apter Box ¹³ vith Time Delay Adapt gency Separate Circui attery Back Up Adapt ntrol (Specify Voltage Slass	tage) apter Box ^{12, 13} er Box (Also Strik t Adapter Box ¹³ er Box ^{13, 14}	tes at Cold Start) ¹³	VA2001-XX=Thru-Way (VA2002=Wire Guard Kit	

NOTES:

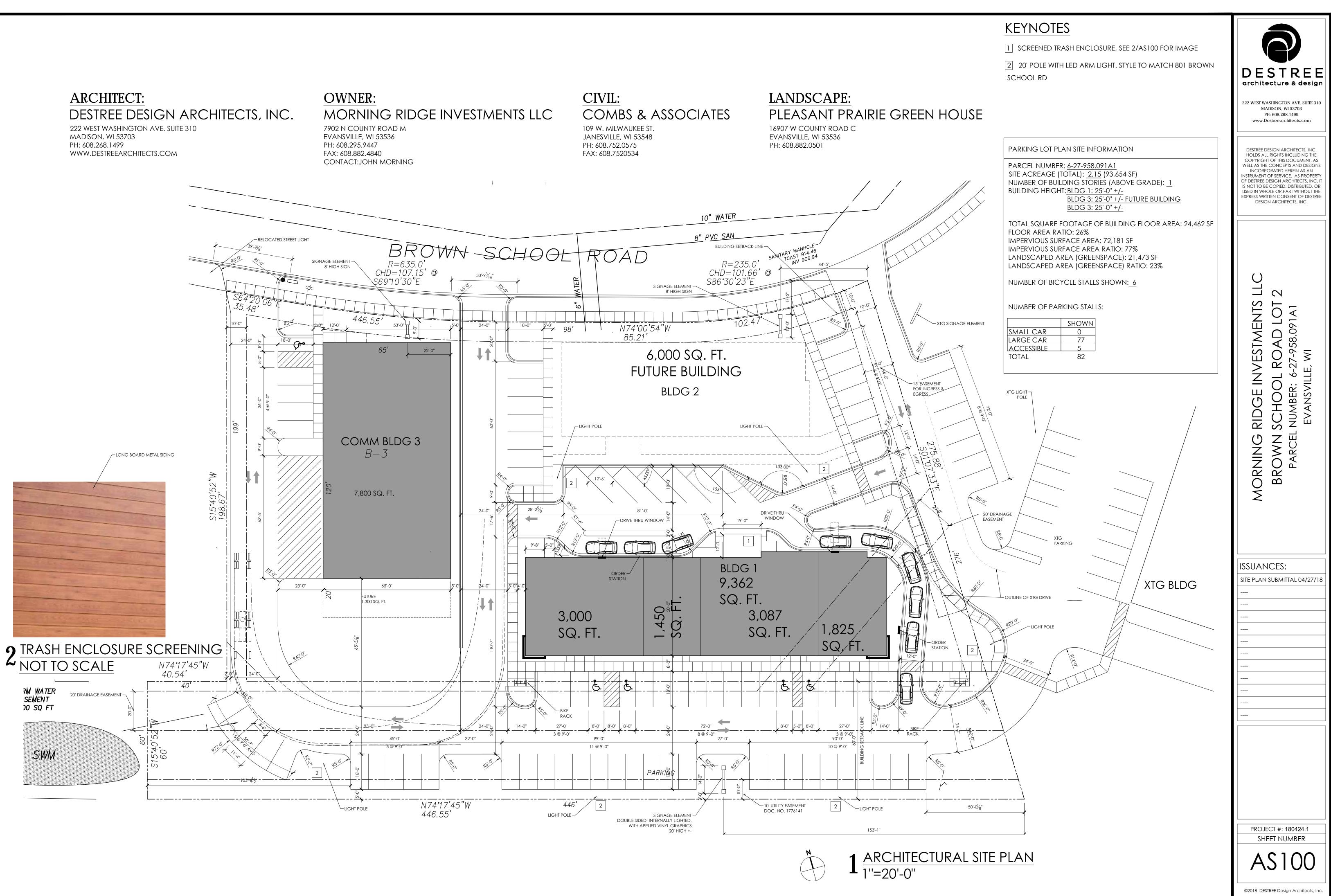
NOTES:
1. All Pulse Start Metal Halide lamps are T6 envelope with G12 lamp base. All High Pressure Sodium lamps are T6 envelope with GX12 lamp base.
2. All 26/32/42/57W Compact Fluorescent lamps feature a 4-pin lamp base. Available in CFM and CFG distributions only.
3. Dual Compact Fluorescent lamps.
4. Nominal M.O.L lamp length of 57W Compact Fluorescent not to exceed 7".
5. Compact Fluorescent ballasts are 120 through 277V. Specify with UNV voltage designation.
6. Products also available in non-US voltages and 50Hz for international markets. Consult factory for availability and ordering information.
7. Dual-tap is 120/277V wired 277V.
8. Multi-tap is 120/277V wired 277V.
9. Triple-tap is 120/277V wired 277V.
9. Triple-tap is 120/277V wired 277V.
10. 120V through 277V only. Electronic ballast standard with all Compact Fluorescent lamps. EB available with 39/70/100/150W Pulse Start Metal Halide lamps. 150W requires and is supplied with VA2001 Thru-way Box. Not available with OAB or EMAB options.
11. Custom and RAL color matching available upon request. Consult your lighting representative at Eaton for more information.
12. Dual switching requires dual 26, 32 or 42W Compact Fluorescent lamps. Allows independent switching control of each lamp through use of two electronic ballasts. Allows 50% power reduction when dual ballasts are independently wired and controlled. Dual switching requires dual 20, 52 of 42W compact Pludiescent lamps. Anows independent switching control of each ramp timogin due of two electronic dation independently wired and controlled.
 VA2001 and thru-way adapter box options to be mounted facing downward only. Cannot be used for primary "uplight only" applications.
 Compact Fluorescent lamps only. Battery backup provides 90 minutes of supplemental light, minimum operating temperature of 32°F (0°C), 42W maximum.
 For use in down lighting applications only.
 For use in down lighting applications only.
 For set secondary lens provided standard on 3SG, FTG and CFG distributions.
 Replace XX with color suffix.



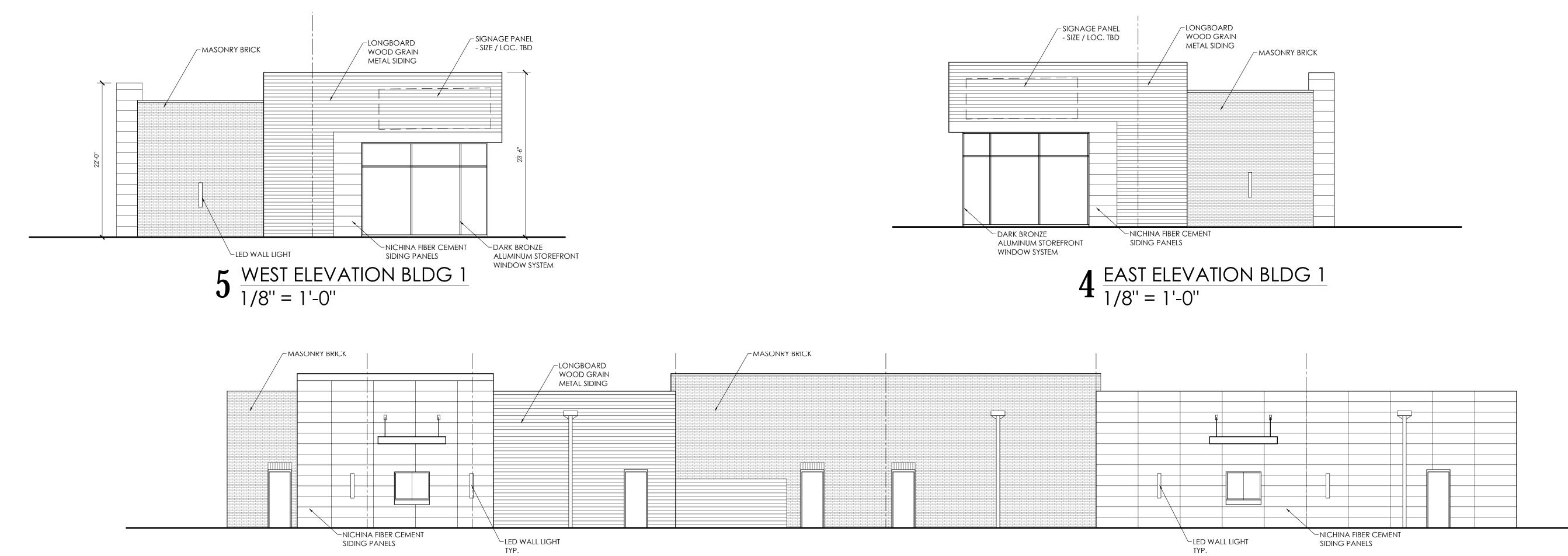
LE	EGEND					
COMMON NAME	QTY	BOTANICAL NAME				
SHRUB, DECIDUOUS						
BURNING BUSH FALL COLOR		MUS ALATA				
BLILAC, SENSATION SHRUB, EVERGREEN CONIFER	19 STRING	SA VULGARIS 'SENSATION'				
TEW, DENSIFORMIS HEDGE	22 TAXUS	DENSIFORMIS				Landscape Design b
TREE, DECIDUOUS						
CRABAPPLE, PRAIRIE FIRE		'PRAIRIEFIRE'				Kendall Wethal
ULACIVORY SILK		SA RETICULATA 'IVORY SILK'				Urban Landscaping
MAPLE, SUGAR MAJESTY	6 ACER	SACCHARUM 'FLAX MILL'				
TREE, EVERGREEN		OCCIDENTALIS 'TECHNY'	-			
PINE, EASTERN WHITE	7 PINUS S					
				1		Date: 4/26/2018
	\sim	_	~			
	2-	53	12			Landscape Plan:
		for Va	C She	1 1		
80		1001		¥ \		2
	1 10 10	8	1 1 100 K			Draum Cahaal Daad Jaka
		Card Card		200		Brown School Road - John
0				200		Brown School Road - John
000	LITADI					Brown School Road - John
00000	CICKOLT					Brown School Road - John
	CICOTO	00000000				
0000000	C N C N N N					Scale: 1/64" = 1
	A. CRUCKICI			- AD		
				00000		Scale: 1/64" = 1
				- AD		Scale: 1/64" = 1
				- AD		Scale: 1/64" = 1
				10000		Scale: 1/64" = 1
				10000		Scale: 1/64" = 1
				10000		Scale: 1/64" = 1
a for the second				00000		Scale: 1/64" = 1
a for the second				00000		Scale: 1/64" = 1
a for the second	CHENTER CHENTER			00000		Scale: 1/64" = 1
a for the second				00000		Scale: 1/64" = 1
a for the second				00000		Scale: 1/64" = 1
	A CARLON CONTRACTOR OF CONTRACTO			00000	200	Scale: 1/64" = 1

Б

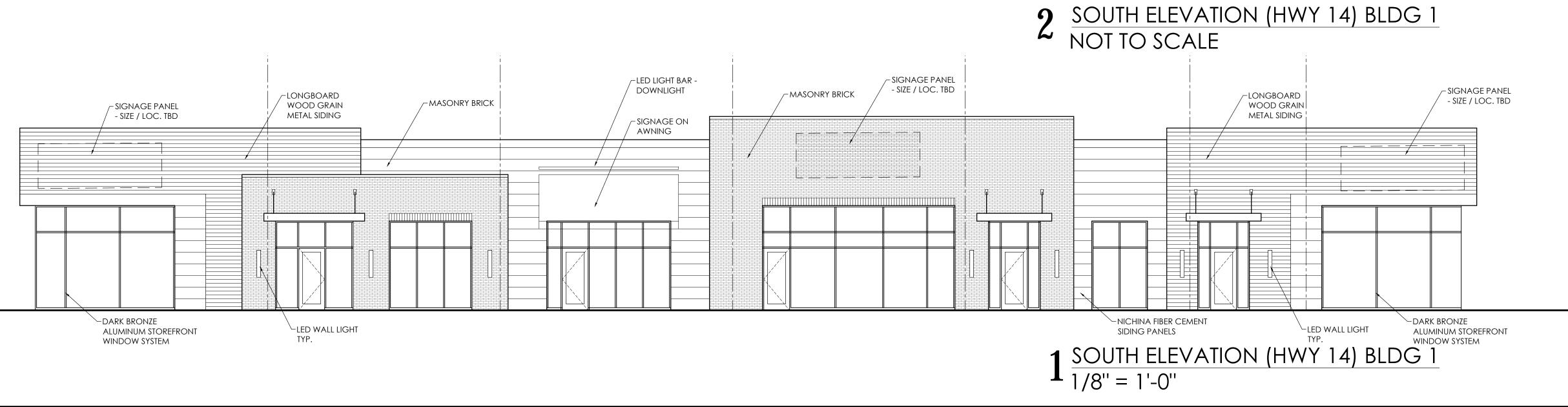
222 WEST WASHINGTON AVE. SUITE 310 MADISON, WI 53703 WWW.DESTREEARCHITECTS.COM



04/27/2018 PLOT DATE:






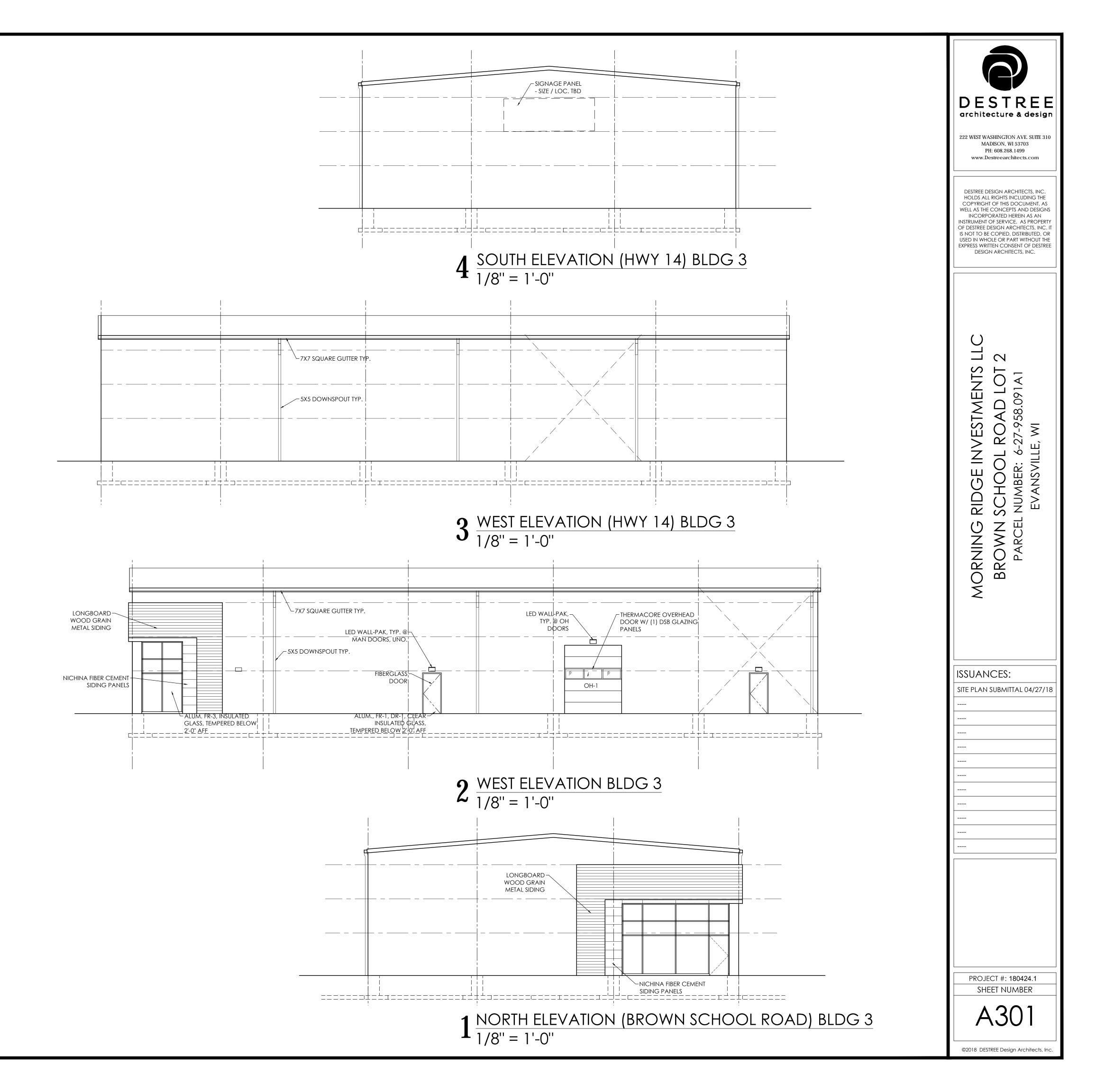


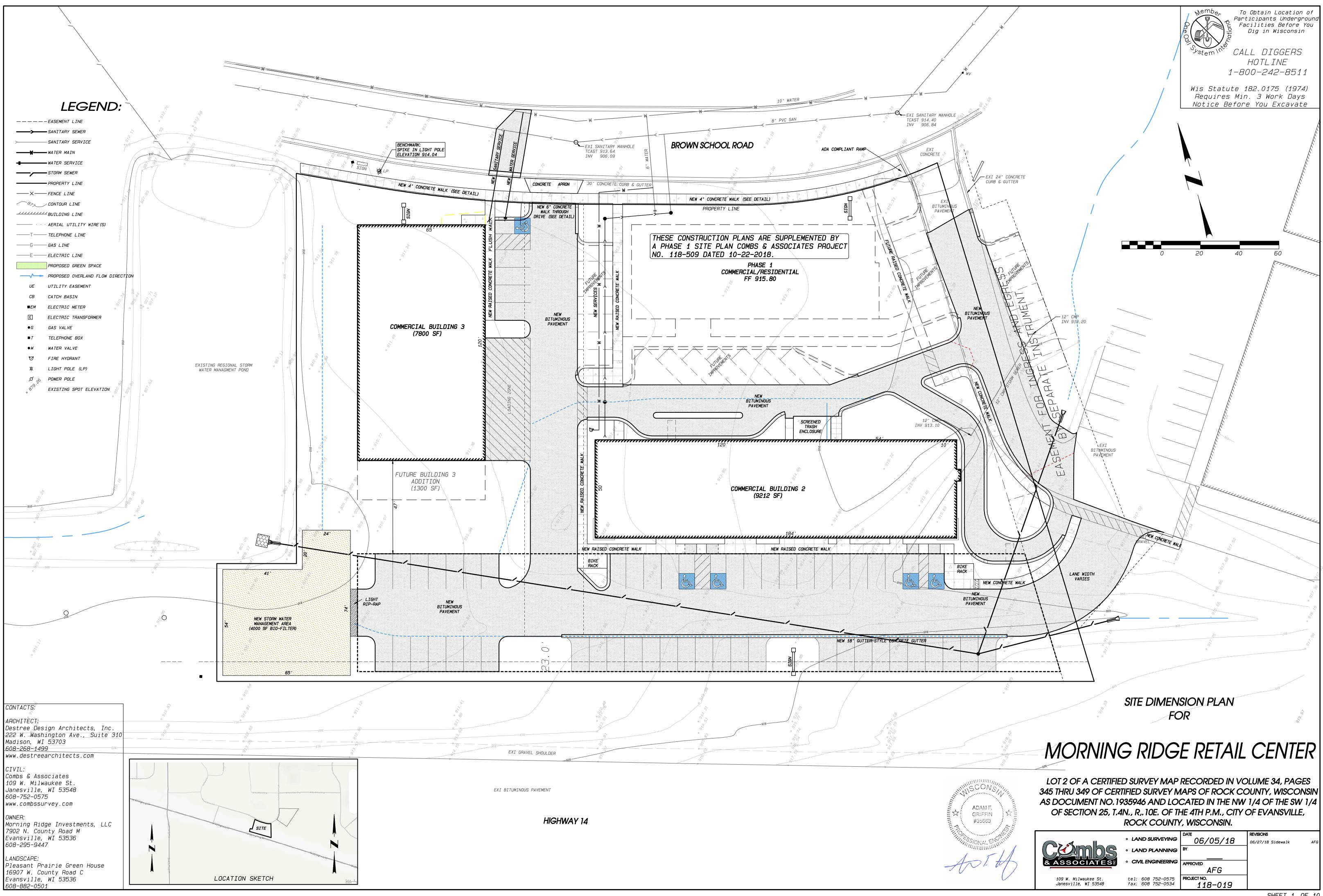
RENDERING OF 2

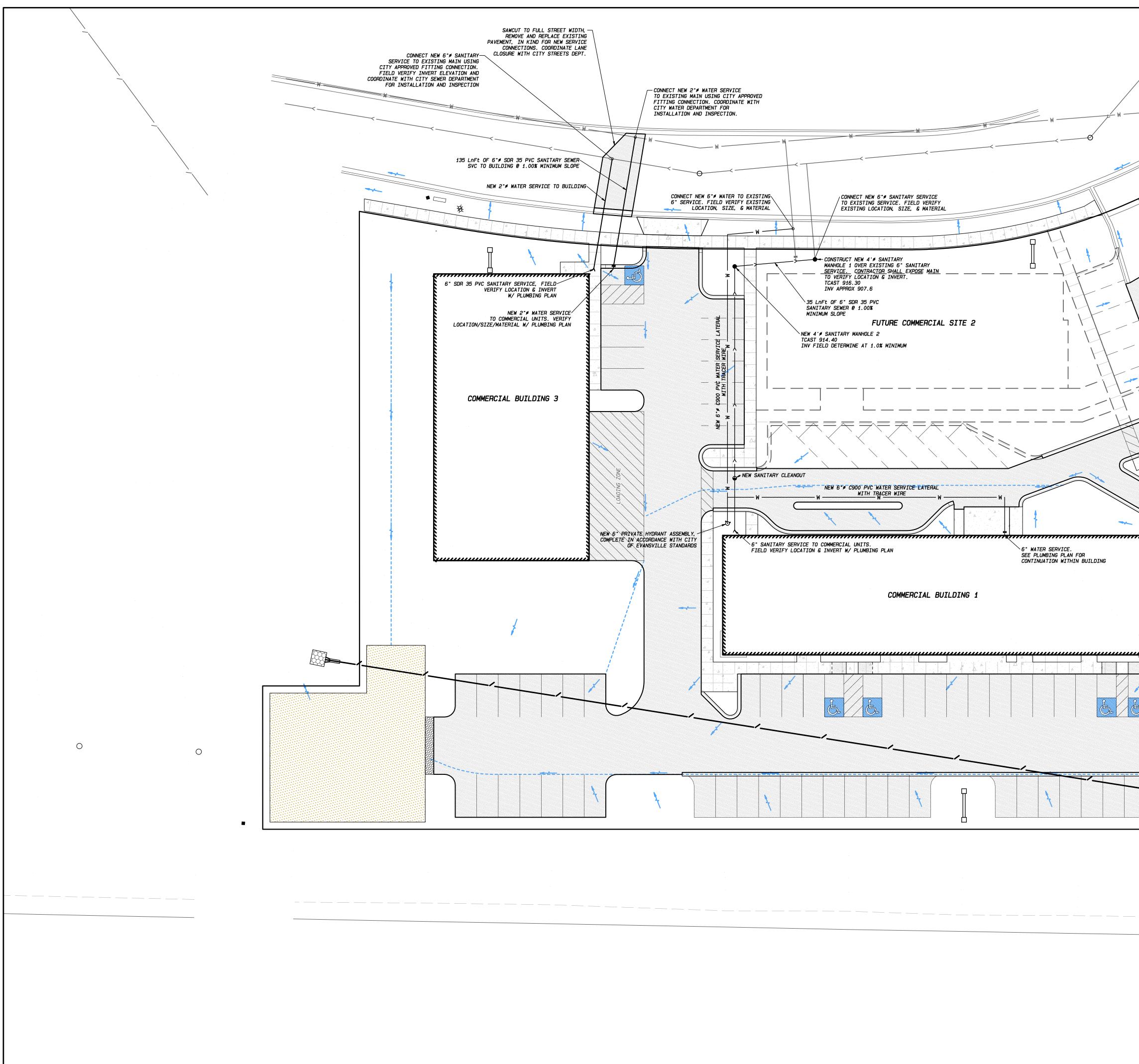
$3 \, \frac{\text{NORTH ELEVATION (BROWN SCHOOL ROAD) BLDG 1}}{1/8^{\prime\prime} = 1^{\prime} \text{-}0^{\prime\prime}}$



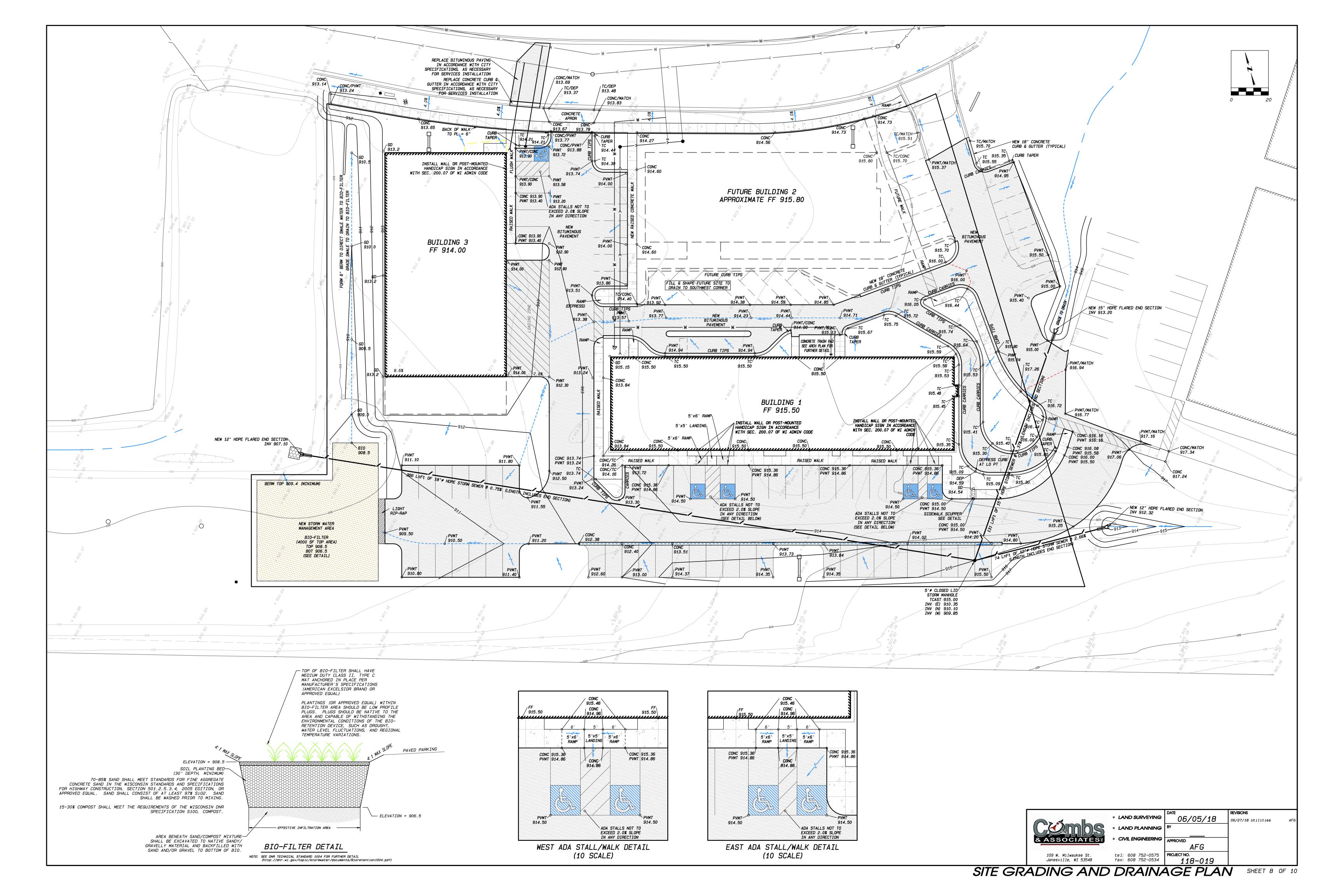
©2018 DESTREE Design Architects, Inc.







& ASSOCIATES	 LAND SURVEYING LAND PLANNING CIVIL ENGINEERING tel: 608 752-0575 fax: 608 752-0534 	DATE 06/05/18 BY APPROVED AFG PROJECT NO. 118-019 LITY PLAN	REVISIONS 06/27/18 Utilities AFG SHEET 7 OF 10



Document Title

Document Number

\$

City of Evansville, County of Rock, State of Wisconsin



Tx:4099344

2202945

SANDY DISRUD REGISTER OF DEEDS ROCK COUNTY, WI RECORDED ON 10/26/2021 12:05 PM REC FEE: 30.00 PAGES: 7

Recording Area

Name and Return Address Document Prepared by: Jason Sergeant, City of Evansville PO Box 76 Evansville, WI 53536

7

6-27-989.091A1

Parcel Identification Number (PIN)

THIS PAGE IS PART OF THIS LEGAL DOCUMENT - DO NOT REMOVE.

This information must be completed by submitter: <u>document title, name & return address, and PIN</u> (if required). Other information such as the granting clause, legal description, etc., may be placed on this first page of the document or may be placed on additional pages of the document. WRDA Rev. 12/22/2010

RECORD OF DECISION CONDITIONAL USE PERMIT

LIGHT INDUSTRIAL INCIDENTAL TO INDOOR SALES

Morning Ridge Development

1. Date of Plan Commission Action: 5/1/2018

- 2. Description of the Property: 777 to 797 Brown School Road, City of Evansville, County of Rock, State of Wisconsin
- 3. Parcel Number: 6-27-989.091A1
- 4. Legal Description: PT NW1/4 SW1/4 CERTIFIED SURVEY MAP #1935946 VOL 34 PG 345-349 LOT 2CITY OF EVANSVILLE, COUNTY OF ROCK, STATE OF WISCONSIN
- 5. **Property Owner(s):** Morning Ridge Development
- 6. Document Prepared By: Jason Sergeant, City of Evansville Community Development Director
- 7. Action of the Plan Commission: Motion to approve the site plan and issuance of a Conditional Use Permit to allow Light Industrial Activities Incidental to Indoor Sales or Service Land Use per section 130-530 on parcel of land 6-27-958.091A1 (Tax ID 222070001011) located on Brown School Road, finding that the benefits of the use outweigh any potential adverse impacts, and that the proposed use is consistent with the required standards and criteria for issuance of a CUP set forth in Section 130-104(3)(a) through (e) of the Zoning Ordinance, subject to the following conditions:
 - 1) Conditional Use Permit is recorded with Register of Deeds
 - 2) Any variation from plans approved by staff or Plan Commission if necessary.
 - All product storage and customization operations are contained entirely within the building.
 - 4) Conditions of Application SP-2018-01 are satisfied
- 8. Approval period: This use shall be initiated within 365 days and operational within 730 days from the date of Plan Commission action. If the use is not established within this time period, this approval shall automatically become null and void. This approval period may be extended by submitting a written request to the City Clerk at least 60 days in advance of such expiration and granting of such request by the Community Development Director. Per Section 130-110 of City ordinances, if the use is discontinued for a period of more than 365 days, the CUP is automatically invalidated.
- **9.** Change of Ownership: This approval runs with the land and shall be transferred to subsequent property owners.

- **10. Authorization:** The Conditional Use Permit was approved by a unanimous vote of the members of the Plan Commission of the City of Evansville, Wisconsin at a meeting held on May 1, 2018.
- **11. Recordation with County:** The applicant shall record this Record of Decision with the Rock County Register of Deeds office and provide proof of such recordation to the City Community Development Director.

APPROVED:

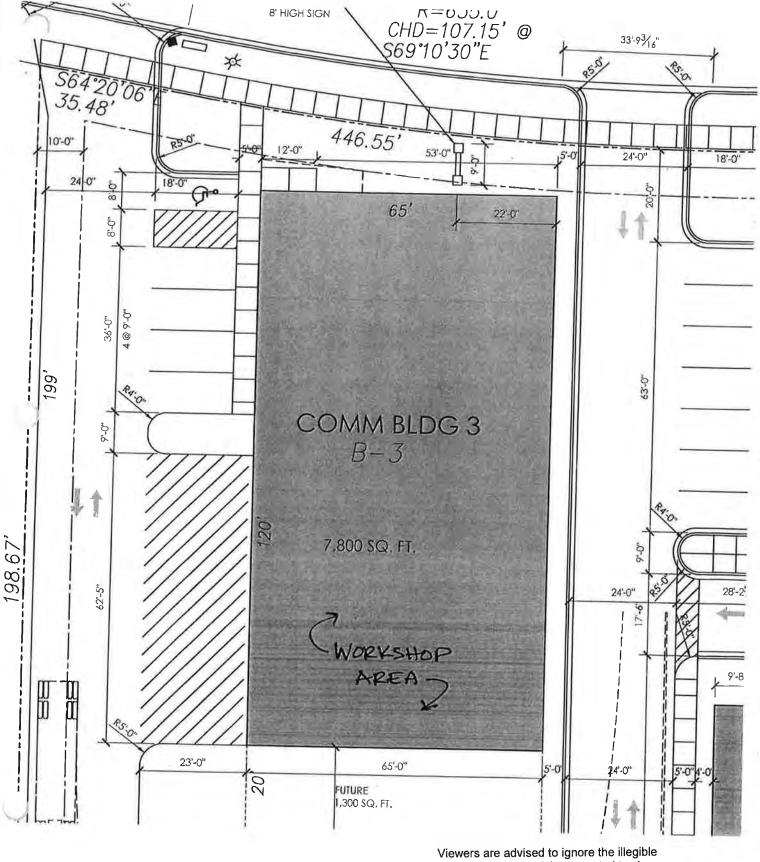
11

2021

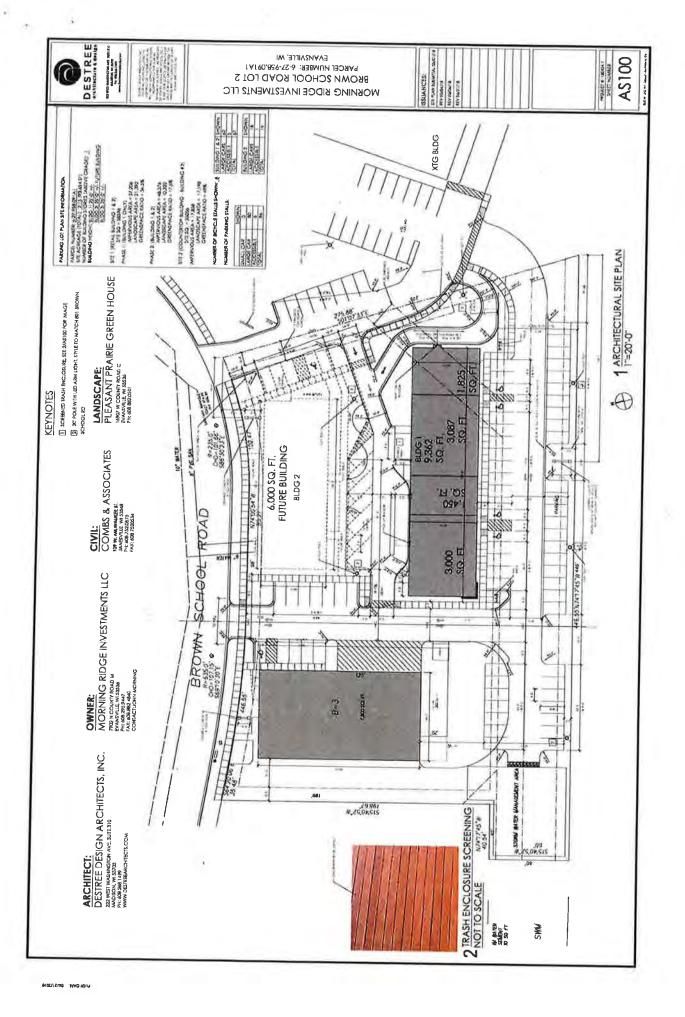
Jason Sergeant, Community Development Director

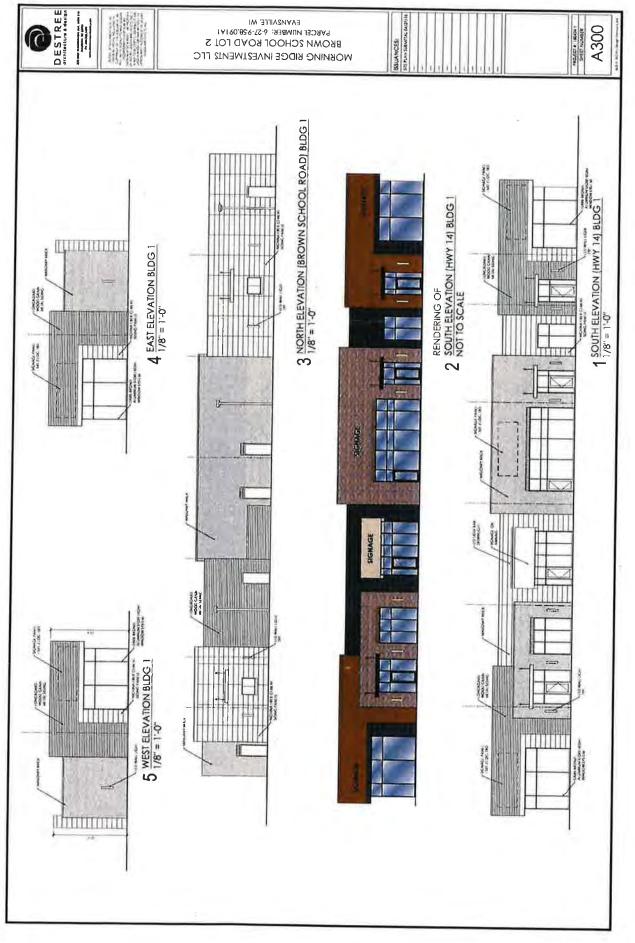
STATE OF WISCONSIN County of Rock

7th day of September, 2021 Subscribed and sworn to before me this NOTARL PUBLIC PUBLIC Notarv **Printed Name** My Commission Expires 06-13-2023

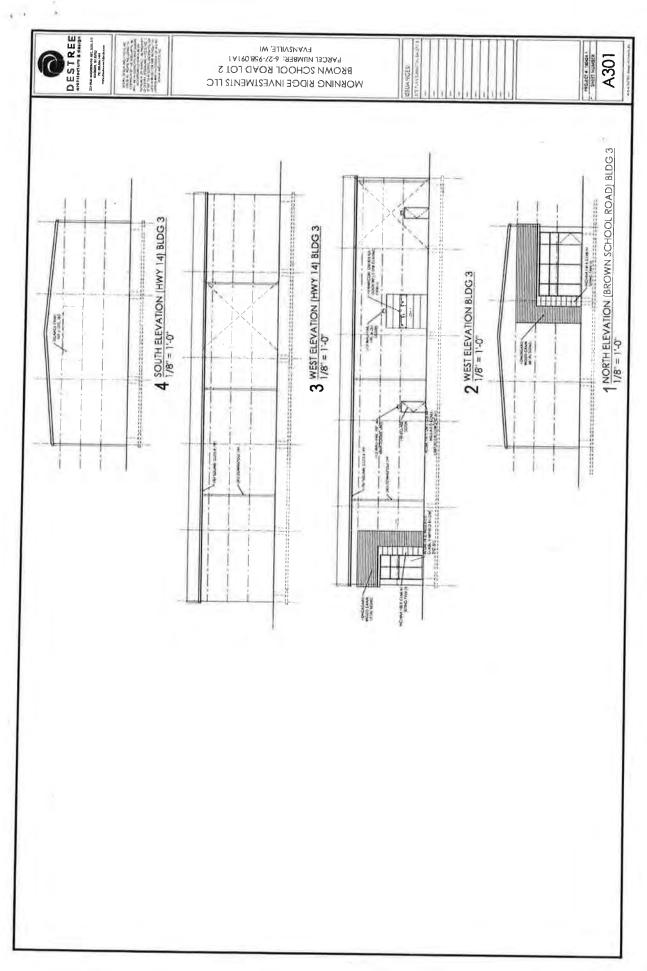


Viewers are advised to ignore the illegible text on the map(s). It is presented to show spatial relationships only. Authorized by: PML





BLOI DVLE ON/11/2018



MOLO ONI CHISTISE

4

÷

ŝ

CONDITIONAL USE PERMIT MIXED COMMERCIAL/RESIDENTIAL

Document Title

Document Number

City of Evansville, County of Rock, State of Wisconsin



2202946

SANDY DISRUD REGISTER OF DEEDS ROCK COUNTY, WI RECORDED ON 10/26/2021 12:05 PM REC FEE: 30.00 PAGES: 17

Recording Area

Name and Return Address Document Prepared by: Jason Sergeant, City of Evansville PO Box 529 Evansville, WI 53536

17

6-27-958.091A1

Parcel Identification Number (PIN)

THIS PAGE IS PART OF THIS LEGAL DOCUMENT - DO NOT REMOVE.

This information must be completed by submitter: <u>document title, name & return address, and PIN</u> (if required). Other information such as the granting clause, legal description, etc., may be placed on this first page of the document or may be placed on additional pages of the WRDA Rev. 12/22/2010

RECORD OF DECISION CONDITIONAL USE PERMIT

MIXED COMMERCIAL/RESIDENTIAL

Morning Ridge Development

- 1. Date of Plan Commission Action: 10/1/2018
- 2. Description of the Property: 777 to 797 Brown School Road, City of Evansville, County of Rock, State of Wisconsin
- 3. Parcel Number: 6-27-958.091A1

4. Legal Description:

tri da Granda

> PT NW1/4 SW1/4 CERTIFIED SURVEY MAP #1935946 VOL 34 PG 345-349 LOT 2 CITY OF EVANSVILLE, COUNTY OF ROCK, STATE OF WISCONSIN

- 5. Property Owner(s): PHILLIPS-MORNING INVESTMENT GROUP LLC
- 6. Document Prepared By: Jason Sergeant, City of Evansville Community Development Director
- 7. Action of the Plan Commission: Motion to approve issuance of a Conditional Use Permit for Business District Mixed Commercial/Residential use to construct a building with residential units on the main floor per Section 130-141 per on parcel of land 6-27-958.091A1 (Tax ID 2220700001011) on Brown School Road, finding that the benefits of the use outweigh any potential adverse impacts, and that the proposed use is consistent with the required standards and criteria for issuance of a CUP set forth in Section 130-104(3)(a) through (e) of the Zoning Ordinance, subject to the following conditions:
 - 1) Conditional Use Permit is recorded with the Rock County Register of Deeds.
 - 2) Any variation from plans approved by staff or Plan Commission if necessary
 - 3) Building Elevations submitted for Staff Approval
 - 4) Conditions of SP-2018-01are met
 - 5) Concrete sidewalks are shown
- 8. Approval period: This use shall be initiated within 365 days and operational within 730 days from the date of Plan Commission action. If the use is not established within this time period, this approval shall automatically become null and void. This approval period may be extended by submitting a written request to the City Clerk at least 60 days in advance of such expiration and granting of such request by the Community Development Director. Per Section 130-110 of City ordinances, if the use is discontinued for a period of more than 365 days, the CUP is automatically invalidated.

- 9. Change of Ownership: This approval runs with the land and shall be transferred to subsequent property owners.
- 10. Authorization: The Conditional Use Permit was approved by a majority vote of the members of the Plan Commission of the City of Evansville, Wisconsin at a meeting held on October 1, 2018.
- 11. Recordation with County: The applicant shall record this Record of Decision with the Rock County Register of Deeds office and provide proof of such recordation to the City Community Development Director.

APPROVED:

21 Date

Jason Sergeant, Community Development Director

STATE OF WISCONSIN **County of Rock**

Subscribed and sworn to before me this

Tth day of September, 2021

Notary

Printed Name

My Commission Expires <u>06-13-2023</u>



CONDITIONAL USE APPLICATION

Evansville, Wisconsin Version: December 2017

General instructions. Complete this application as it applies to your project. Submit one copy of the application form, 20 copies of any maps, and the required application fee to the Community Development Director. Before you formally submit your application and fee, you may submit one copy to the Community Development Director, who will ensure it is complete. If you have any questions, contact the Interim Community Development Director at 603.882.2285 or <u>lason.sergeant@ci.evansville.wi.gov</u>. You may download this file off of the City's website at: <u>www.ci.evansville.wi.gov</u>.

PLEASE COMPLETE ALL SECTIONS OF THIS APPLICATION AND INCLUDE ALL REQUESTED MAPS. THE APPLICATION WILL NOT BE REVIEWED UNTIL THE ENTIRE APPLICATION IS COMPLETED.

Applicant information	
Applicant name	TORIVING RINGE THIRST.
Street address	1902 N CTY M
City	FJANSVILLE
State and zip code	WI 53536
Daytime telephone number	608-295-9447
Fax number, if any	
E-mail, if any	

Initial application fee	\$300
Receipt number	
Date of pre-application meeting	
Date of determination of completeness	
Name of zoning administrator	_
Date of Plan Commission review	
Application number	108-2018-09

- Office Use Only -

2. Agent contact information. Include the names of agents, if any, that helped prepar

Ag	Agent 1	
_	JOHN MORNING	Name
	MORNING RIDGE DEK	Company
	7902 N CTYM	Street address
	EVANSVILLE	City
	WI 53536	State and zip code
	608-295-9447	Daytime telephone number
		Fax number, if any
		E-mail, if any

CITY OF EVALUATION STREFT 31 COUTH MADISON STREFT PO BOX 76 EVANSVILLE VI 53536 608-892-2266 Receipt No: 1.129917 Sep 4, 2016

MORNING RIDGE DEVELOPMENT LITU

Previous Balance: LICENSES/PERMITS	.00	
PERMITS - CONDITIONAL USE PERMIT: LDT 2 BROWN SCHOOL RU 10-44400-560 ZONING PERMITS & FEES	300.00	are advised to ignore the illegible
Total:	300.00	
CHECK	4 ¹	t pas
Check No: 2280 Payor:	3110,000	ivhe e
HORNING RIDGE DEVELOPMENT LITU		0
Total Applied:	300,00	Viewore
Change Tendered:	.00	Vioi
Duplicate Copy 09/04/2018 09:48AM		

3. Subject property information

1.

Street address	LOT 2	BROWN SCHI
Parcel number	6 – 27 –	Note: the parcel numbe obtained from the City.
Current zoning classification(s)	Agricultural District	A
	Residential Districts	RR LL-R12 LL-R15 R-1
	Business Districts	B-1 B-2 B-3 B-4 B-5
	Planned Office District	0-1
	Industrial Districts	I-1 I-2 I-3

Viewers are advised to ignore the illegible text on the map(s). It is presented to show spatial relationships only.

CONDITIONAL USE APPLICATION Evansville, Wisconsin Version: December 2017

Describe the current use	VACANT LAND	
Full legal description *You can request this information from Real Property Division of Rock County	ON FILE	
This may be attached as a separate file		

Proposed use. Describe the proposed use. 4.

> BUS. DIST. MIXED COMM/RES 130 - 141

Operating conditions. For non-residential uses, describe anticipated operating conditions (hours of operation, conditions that may affect 5. surrounding properties, etc.)

NORMAL BUSINESS HOURS Potential nuisances. Describe any potential nuisances relating to street access, traffic visibility, parking, loading, exterior storage, exterior 6. lighting, vibration, noise, air pollution, odor, electromagnetic radiation, glare and heat, fire and explosion, toxic or noxious materials, waste materials, drainage, and hazardous materials.

Review criteria. Describe the reasons why you believe the proposed use is in keeping with the City's master plan. Refer to Section 130-104(3)a-f 7. of the Municipal Code for the review criteria.

USE COMPLIES WITH MASTER PLAN

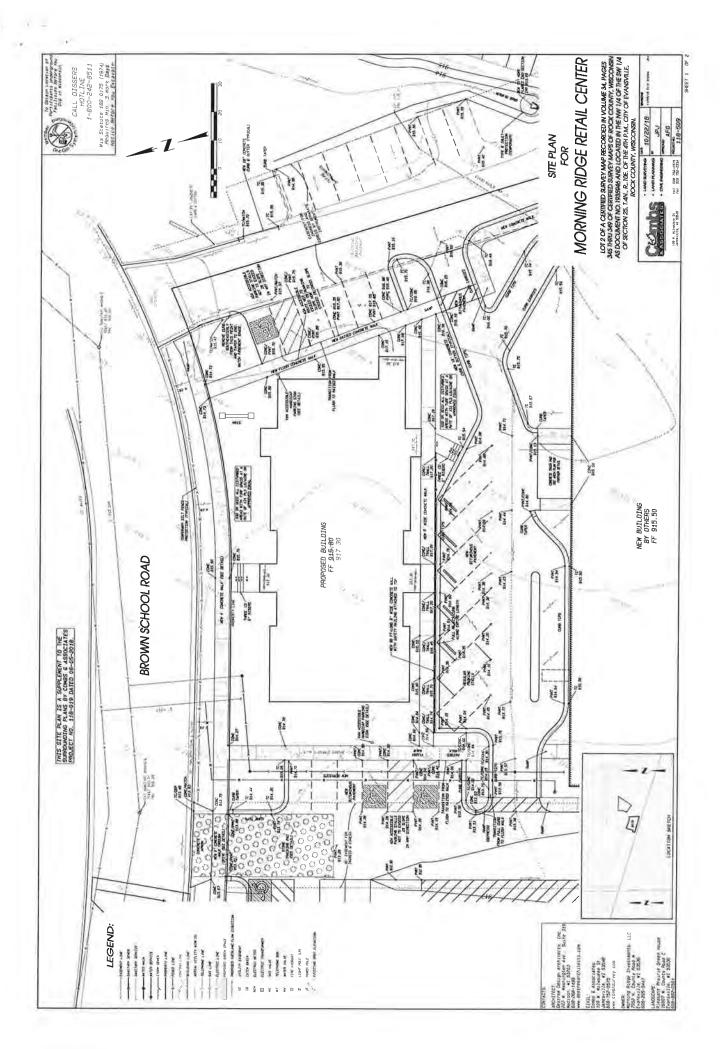
CONDITIONAL USE APPLICATION

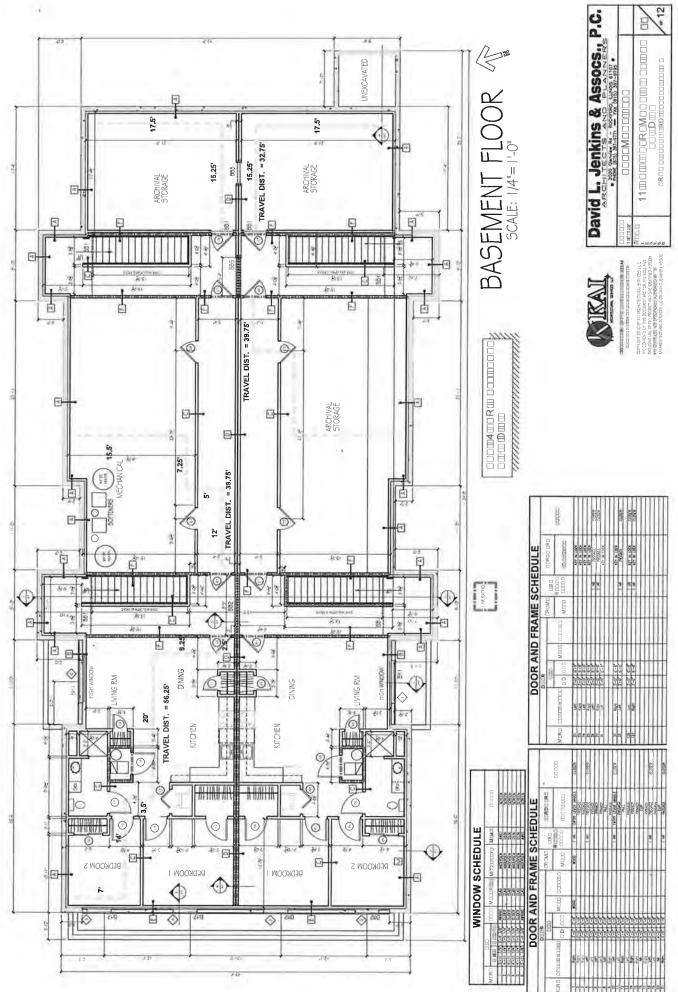
Evansville, Wisconsin Version: December 2017

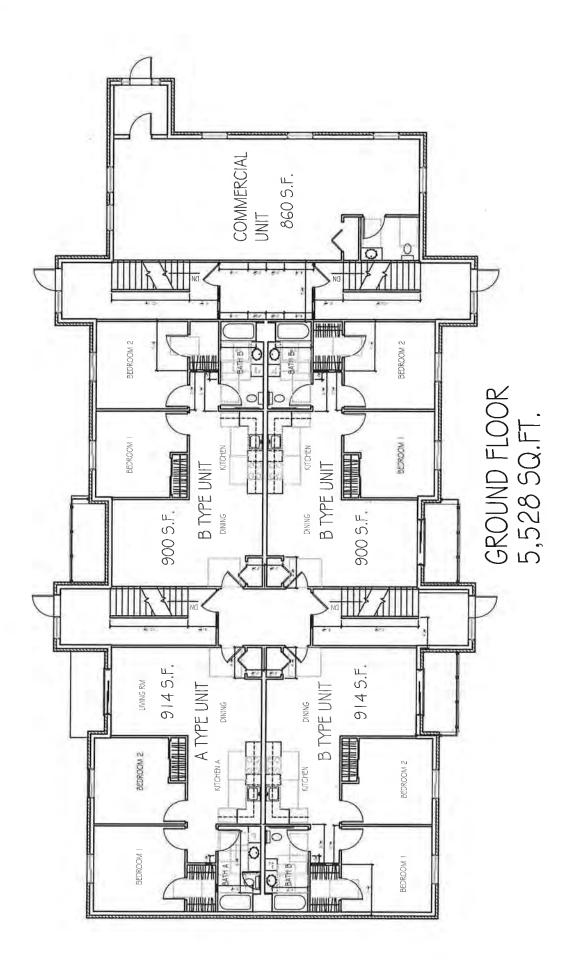
8. Other information. Provide any other	
c. Other information, Provide any other	information relating to the intended project and its relation to nearby properties.
FITS WI BUSINE	ELL WITH MIXED RESIDENTIAL 55 COMMUNITY
copy maris 24 x 30 . A checklist of iter	olan (11" x 17") with the application. In addition, the Community Development Director may require one must be shown on the site plan is included at the end of this application.
LOT 2 2.15	ACRES
 Location map. Include a map (8 ½ " x ' 	11") That shows the subject property and all parcels lying within 250 feet of the subject property. This opier, at a scale which is not less than one inch equals 600 feet. It shall include a graphic scale and a
1. Applicant certification	
 I certify that the application is true as of 	the date It was submitted to the City for review.
	ltional fees (above and beyond the initial application fee) consistent with the Municipal Code.
Johnmani	ing Sept 4, 2018
pplicant Signature	Date
 Landlord certification (if applicable) *If you do not own the building that house 	es your business, you must have your landlord sign this application
	the date it was submitted to the Cily for review.
The applicant has discussed their plans	with me, and I support their application for this conditional use permit in my building.
andlord Signature	Date
overning Regulations The procedures an	d standards governing this application process are found in Chapter 130, Article 2, Division 8, of the
Municipal Code.	

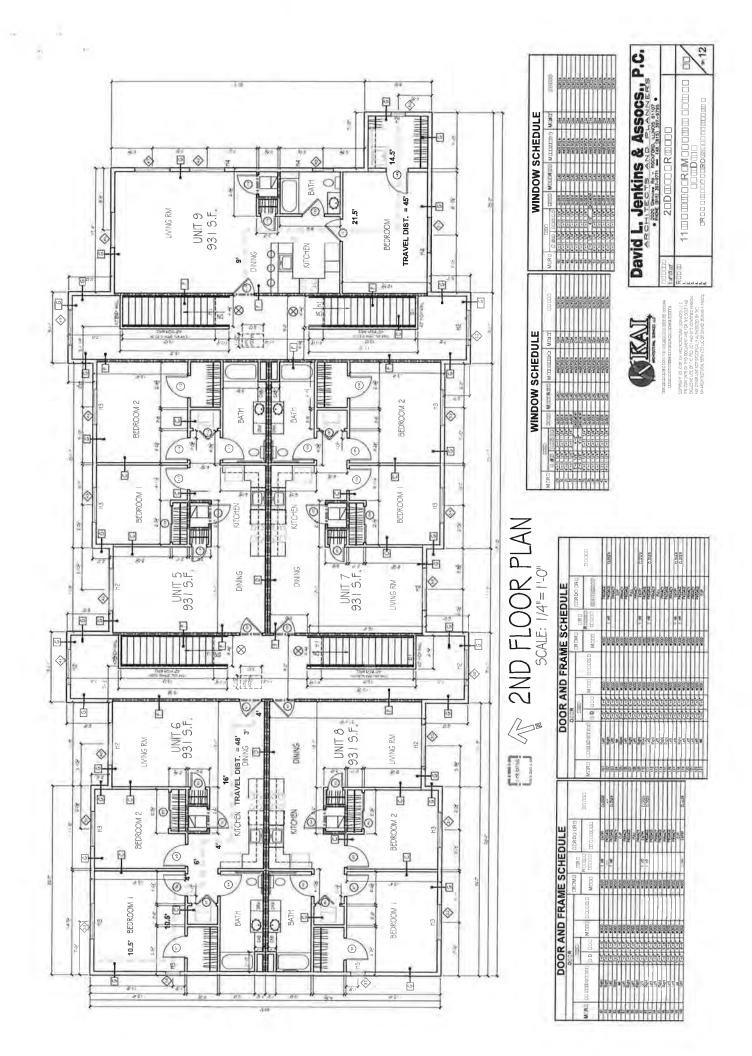
CONDITIONAL USE APPLICATION Evansville, Wisconsin Version: December 2017

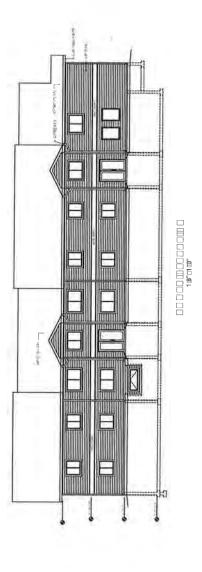
		Com	plete ?
Site	Plan Checklist	Yes	No
а.	Title block with name, address, and phone and fex numbers of the current property owner and/or agents (developer, architect, engineer, planner) for the project		D
b.	Date of the original plan and the latest date of revision		
C.	North arrow and graphic scale (not smaller than one inch equals 100 feet)		
d,	Parcel number of the subject property		
e.	Property lines and existing and proposed right-of-way lines, with bearings and distances clearly labeled	0	
f.	Existing and proposed easement lines and dimensions with a key on the margin describing ownership and purpose		
g.	Required building setback lines		
h.	Existing and proposed buildings, structures, and paved areas, including building entrances, walks, drives, decks, patios, fences, utility poles, drainage facilities, and walls	D	
i.	The location and dimension (cross section and entry throat) of all access points onto public streets		
J.	The location and dimensions of on-site parking (and off-site parking provisions if they are to be employed), including a summary of the number of parking stalls provided versus required by this chapter	D	
k.	The location and dimension of all loading and service areas of the subject property		
I.	The location of all outdoor storage areas and the design of all screening devices		
m.	The location, type, height, size, and lighting of all signage (existing and proposed)		
n,	The location, type, height, design/type, illumination power and orientation of all exterior lighting on the subject property, including clear demonstration of compliance with lighting requirements of the zoning code		
0.	The location and type of any permanently protected green space areas		
p.	The location of existing and proposed drainage facilities		
q.	In the legend, data for the subject property as follows:		
1.	Lot area (square feet or acres) 2,15 acrea		
2.	Floor area (square feet)		
3.	Floor area ratio		
4.	Impervious surface area (square feet)		
5.	Impervious surface ratio		
6.	Building height (feet)		П



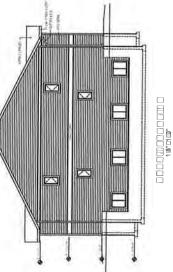




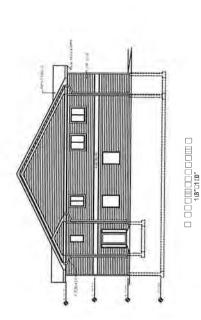


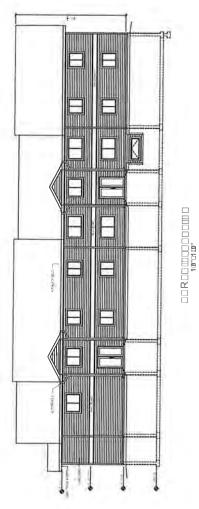


10 i ti









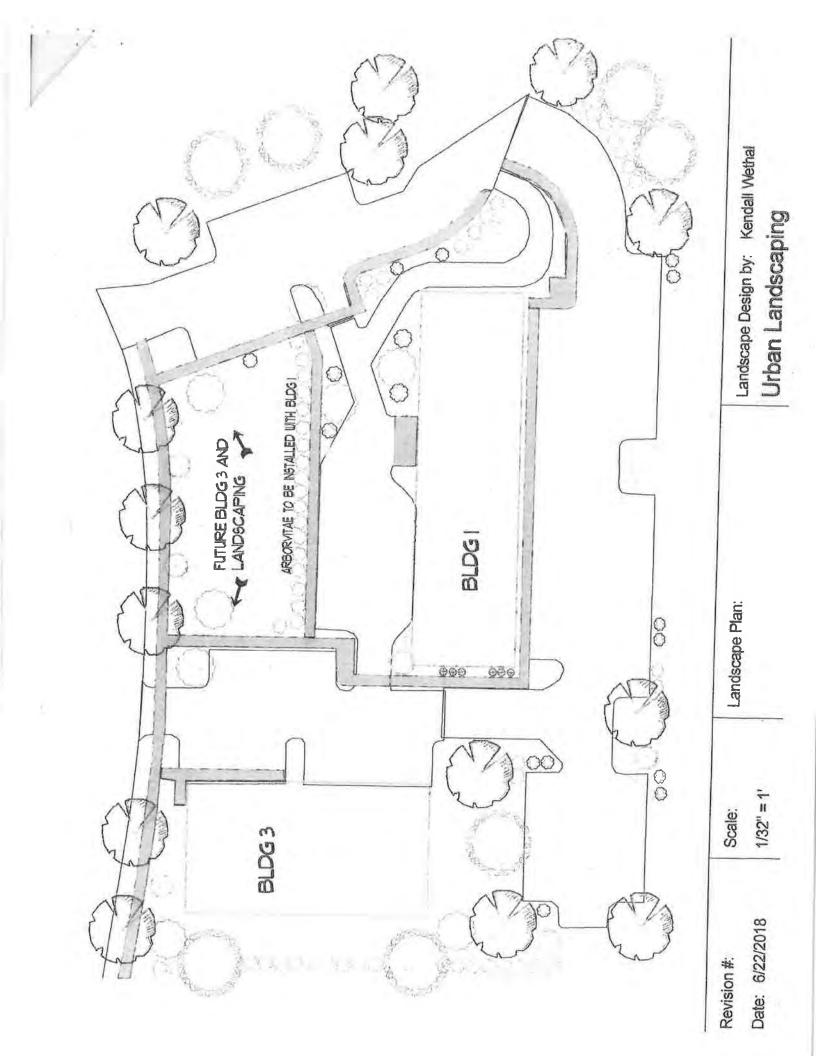


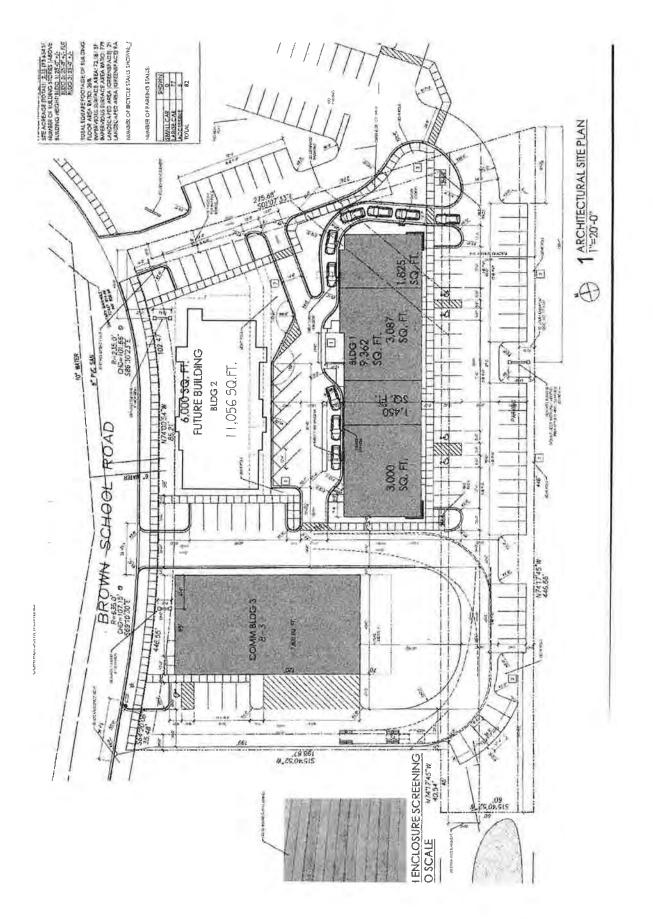
SITE I BLDG I 'LANT LEGEND

LEG COMMON NAME SHRUB, DECIDUOUG BURNING BUGH FALL COLOR LILAC, DWARF KOREAN LILAC, DWARF KOREAN LILAC, DWARF KOREAN SHRUB, EVERGREEN CONIFER SHRUB, EVERGREEN CONIFER TREE, DECIDUOUG CRAB, PRAIRIE FIRE CRAB, SUGAR MAJEST COMMONTAE, TECHNEY ARBORVITAE, TECHNEY 35	LEGEND OR II EUONTMUS ALATA DR II EUONTMUS ALATA T STRINGA PATULA KOREAN R 6 TAXUS DENSIFORMIS 6 MALUS SFP: FRAIRIE FIRE' 3 STRINGA RETICULATA 'IVORY SILK' 9 ACER SACCHARUM 'FLAX MILL' 35 THULA OCCIDENTA IA 'TECHAN'
------------------------------------------------------------------------------------------------------------------------------------------------------------------------------------------------------------------------------------------------------------------------------------------------------------------------------------------------------------------------------------------------------------------------------------------------------------------------------------------------------------------------	----------------------------------------------------------------------------------------------------------------------------------------------------------------------------------------------------------------------------------------------------

SITE 2 BLDG 3 PLANT LEGEND

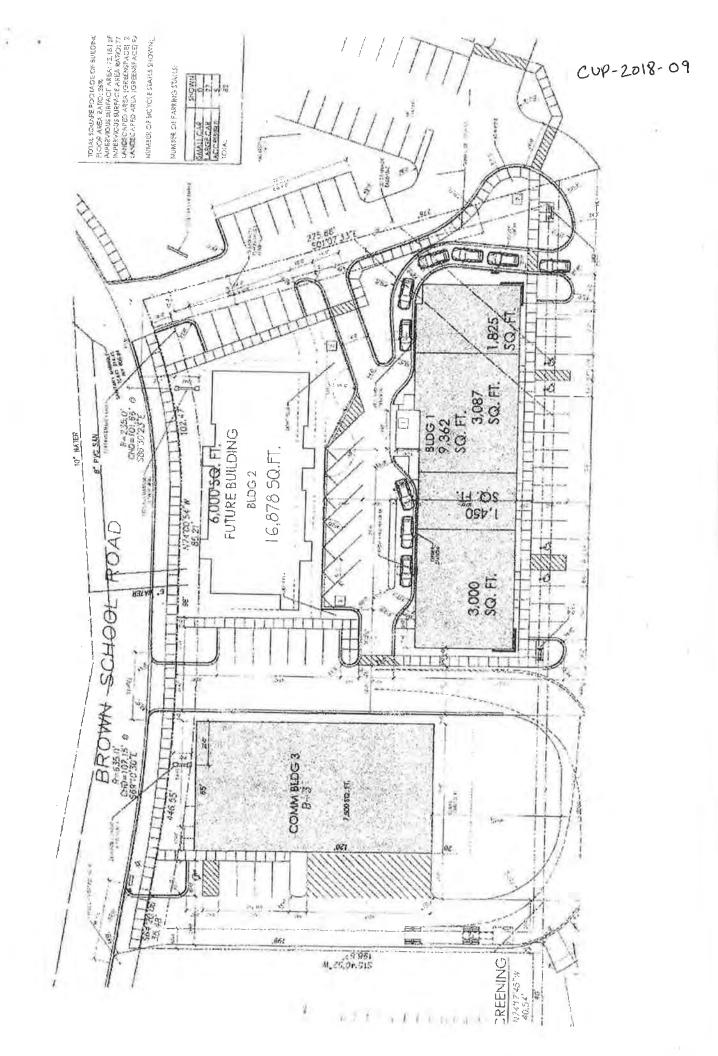
COMMON NAME COMMON NAME COTANICAL NAME SHRUB, DECIDUOUG BOTANICAL NAME BOTANICAL NAME SHRUB, DECIDUOUG BOTANICAL NAME BOTANICAL NAME SHRUB, DECIDUOUG SIT BOTANICAL NAME SURNING BUSH FALL COLOR 5 EUONTMUS ALATA BOTANICAL NAME LILAC, DWARF KOREAN 3 STRINGA PATULA KOREAN 3 STRINGA PATULA KOREAN TREE, DECIDUOUS 5 EUONTMUS ALATA 5 EUONTMUS ALATA CRAB, FRAIRIE FIRE 2 MALUS SPP. FRAIRIE FIRE 5 STRINGA RETICULATA 'IVORY SILK' OHAPLE, SUGAR MAJESTT 6 ACER SACCHARUM 'FLAX MILL' 4 ACER SACCHARUM 'FLAX MILL' ARBORVITAE, TECHNEY 21 THUJA OCCIDENTALIS 'TECHNY' 21 THUJA OCCIDENTALIS 'TECHNY'



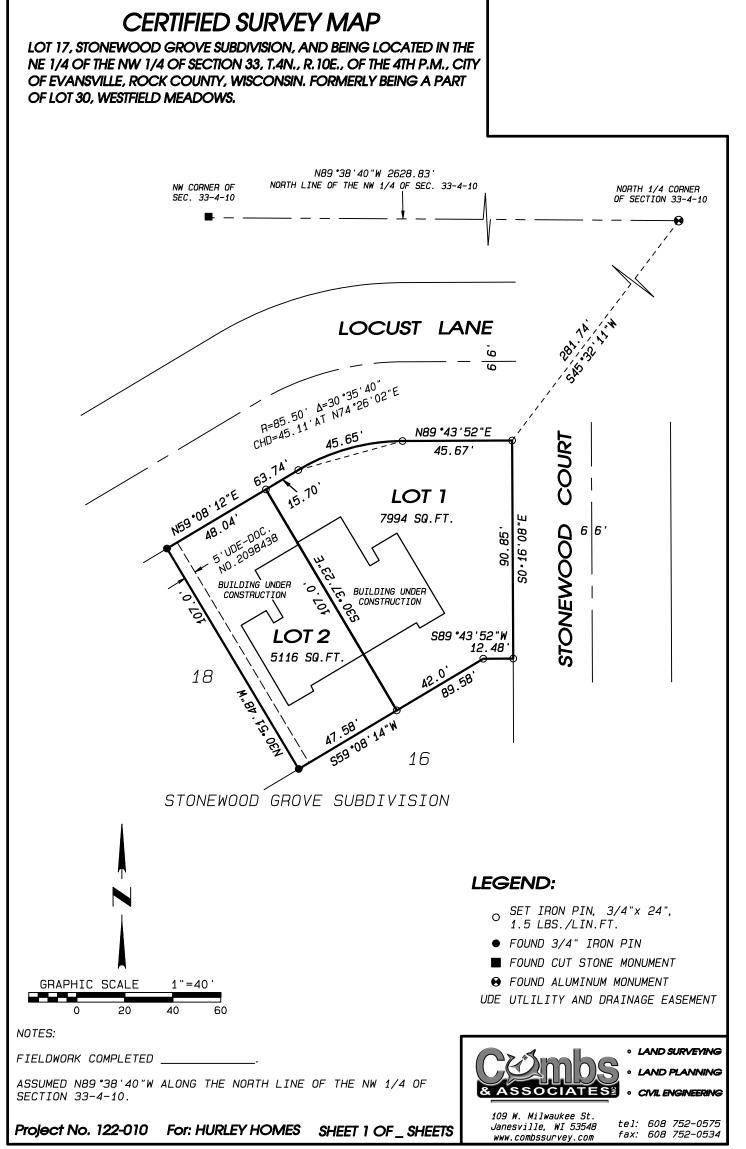


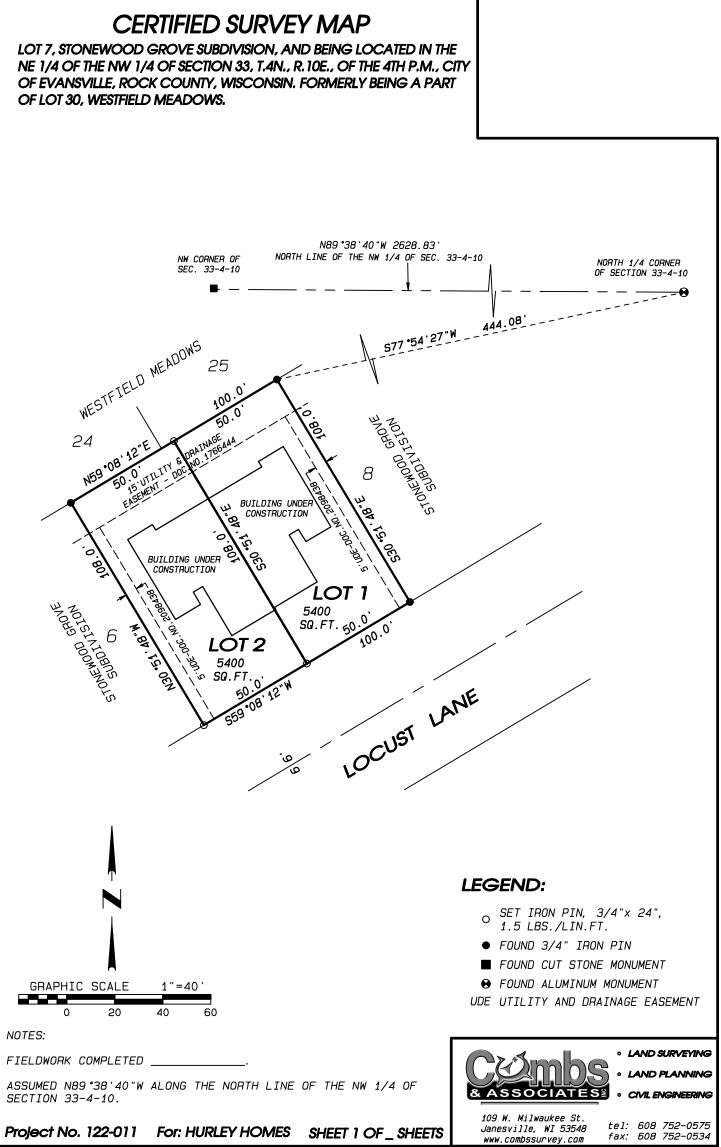
· · ·

Landscape Design by: Kendal Wetha Urban Landscaping	Date: 4/26/2018 Landscape Plan: 2 Brown School Road - John Morning Brown School Road - John Morning Scale: 1/64" = 1' Revision #:	CUP-2018-00
LEGEND LEGEND COMMONIANE att BOTANCAL NAME SHRUIS, DECIDIOUS BOTANCAL NAME SHRUIS, DECIDIOUS BURNING BUSH FALL COLOR 38 EUONTMUS ALATA BURNING BUSH FALL COLOR 38 EUONTMUS ALATA BOTANCAL NAME SHRUIS, DENSIFICALION 39 STRINGA VULGARIS 'SENSATION' BHUS SHRUIS, EVERGREEN CONFER 13 STRINGA VULGARIS 'SENSATION' BHUS SHRUIS, EVERGREEN CONFER 23 TAXUIS DENSIFORMIS BLIA FREE, DEGIDUOUS 23 TAXUIS DENSIFORMIS BLIA TREE, DEGIDUOUS 23 TAXUIS DENSIFORMIS BLIA TREE, DEGIDUOUS 23 TAXUIS DENSIFORMIS BLIA MAPLE, SUGARMALEST 0 MALUS TRAURTEFRE In MALUS TRAURTEFRE O RAPLE, SUGAR MALEST 6 STRINGA RETICULATA 'IVORT SILK' ACER SACCHARUM 'FLAX MILL' ARBORVITAE, TECHNET 3 THULA OCCIDENTALIS 'TECHN' ACER SACCHARUM 'FLAX MILL' ARBORVITAE, TECHNET 3 THULA OCCIDENTALIS 'TECHN' ACER SACCHARUM 'FLAX MILL' O PINE, EASTERN WHTE 7 PNUS STROBUS 3 THULA OCCIDENTALIS 'TECHN'		



ŝ







-FOR CITY STAFF USE ONLY-

Application No.: HPC-2021-

	Application No., In C-2021
DECISION FOR PERMIT TO DEMOLISH A HI CITY OF EVANSVILLE HISTORIC PRESE 31 S. Madison St, Evansv	ISTORIC STRUCTURE ERVATION COMMISSION
This decision form will be completed by the chair of the HPC or	r the Community Development Director.
The Historic Preservation commission is authorized to gra ture when the standards found in section 62-36(11) of th 	ne Municipal Ordinances are met:
The proposed work does not have an adverse ef	fect on adjacent properties
Interproposed work does not have an adverse ef	fect on the entire district
Historic character is preserved	
APPLICANT IS STRUCTURACLE APPLICANT IS REQUESTING APPLICANT IS REQUESTING Approved in Wisconsin State Statutes 66.0413 Date City sent notice to WHS Permit to Demolish (check one): [] Approved, [] Denied, or [] Approved with the DEMOLISM RESIDENCE & B AS PRESENTED on 4/20/2 Approved by: HPC Chairperson Signature	nless and until the Wisconsin Historical pplication or intent to demolish such (3)
HISTORIC PROPERTY INFORM	MATION
Historic Property Address: 14 Railrowd St	Tax ID Number: 222 06 50 6 ላ
Historic Property AHI Number: 85766	Parcel Number: 6-27- <u>905</u>

7**G**

.

February 2021 form [A/D/C]

APPLICATION FOR DEMOLISHING A HISTORIC STRUCTURE CITY OF EVANSVILLE HISTORIC PRESERVATION COMMISSION 31 S. Madison St, PO Box 529, Evansville, WI 53536

\$0.00 Application Fee

This is a request for approval by the Historic Preservation Commission (HPC) to demolish a historic structure in any Historic District or designated by the City of Evansville as a historic building or historic site. Complete all sections of this form. No historic building may be demolished unless and until the Wisconsin Histori-cal Society (WHS) is given 30 days' notice of the order, application or intent to demolish such building, as outlined in Wisconsin State Statutes 66.0413(3). This notice is sent by the City after HPC approval Please contact the Community Development Director, Colette Spranger, at: (608)-882-2263 or colette.spranger@ci.evansville.wi.gov to obtain assistance in completing this form.

SECTION	APPLICANT AND PROPERTY OWNER INFORMATION				
	Applicant Name:	Date Submitted:			
T	Pleasy R. Berg Trust	3/25/22			
	AHI Number (available at www.wisconsinhistory.org) :				
		Parcel Tax ID Number: 222 065064			
	Historic Property Address:	Parcel Number: 6-27- <u>96</u>			
51	14 Railroad St.	Phone: 608-883-0897			
	EVANSUILLE, WI 53536	Email: bergrental (2 att, net			
		0			
	Owner Name (if different from above):	Owner Phone (if different):			
	Owner Address (if different from above):	Owner Email (if different):			
	102 EMAIN St				
	Evansulle, wI 53536				

INSTRUCTIONS: Complete this entire form and submit to City Hall the following:

1. Application Form with attachments (as outlined in Section 5):

- o Clear photo(s) of every portion of the property that will be affected by the work
- Historic photograph(s) (if available)
- o Exterior elevations or sketches of existing conditions and proposed work
- o Site plan (if applicable)
- Copy of demolition notice sent to state
- 2. Building Permit (work cannot begin until Building Inspector has approved a Building Permit)

3. COA Application for proposed work

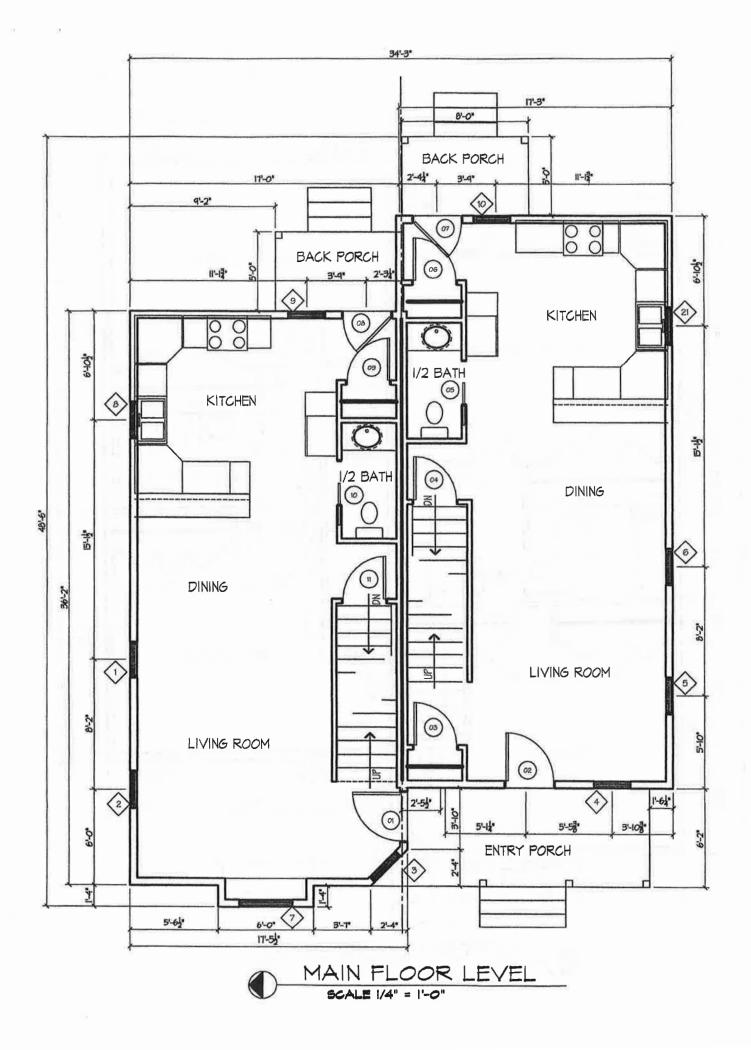
All applications are to be submitted 10 days prior to the HPC meeting. HPC typically meets on the third Wednesday of each month at 6:00pm in City Hall. Applicants are encouraged to appear in person or by authorized representative.

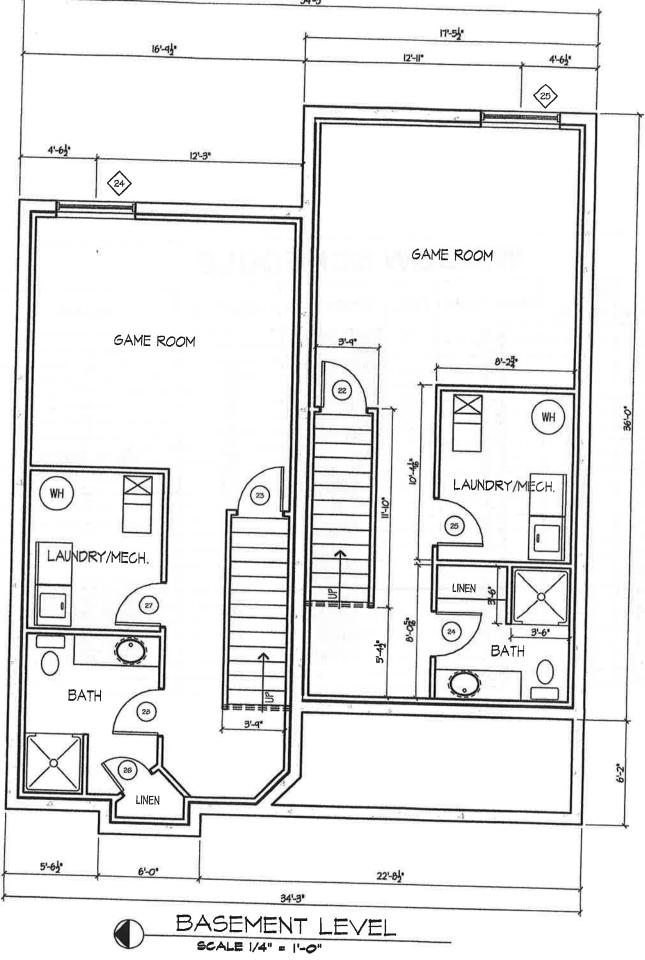
Per Wis. Stat. sec. 943,014., Demolition of a historic building without a City-issued permit is a criminal offense.

SUBMITTED BY: wner/Applicant Signature

I:\Community Development\Forms\Application Forms - Word Format\HPC DEMO Application.docx







34'-3"

	DOOR AND FRAME SCHEDULE									
DOOR					FRAME			TILDULE		
	S	IZE		GLAZING	DETAIL		FIRE	HARDWARE		
MARK	-	1	1							
		HGT	MATL		JAMB	SILL	RATING LABEL	LOCK TYPE	NOTES	
1	3'-0"	6'-8"	FIBERGLASS		6-7/16"	VEC				
2	3'-0"	6'-8"	FIBERGLASS			YES		ENTRY / DB	6 PANEL INSULATE	
3	2'-8"	6'-8"	WOOD		6-7/16" 4-7/16"	YES		ENTRY / DB	6 PANEL INSULATE	
4	2'-8"	6'-8"	WOOD		4-7/16"			PASSAGE	6 PANEL	
5	2'-8"	6'-8"	WOOD		4-7/16"			PASSAGE	6 PANEL	
6	2'-8"	6'-8"	WOOD		4-7/16"			POCKET LATCH	6 PANEL	
7	3'-0"	6'-8"	FIBERGLASS					PASSAGE	6 PANEL	
8	3'-0"	6'-8"	FIBERGLASS		6-7/16"	YES		ENTRY / DB	6 PANEL INSULATE	
9	2'-8"	6'-8"	WOOD		6-7/16"	YES		ENTRY / DB	6 PANEL INSULATE	
10	2'-8"	6'-8"	WOOD					PASSAGE	6 PANEL	
11	2'-8"	6'-8"	WOOD		4-7/16"			POCKET LATCH	6 PANEL	
12	2'-8"	6'-8"	WOOD					PASSAGE	6 PANEL	
	6'-0"	6'-8"	WOOD		4-7/16"			PRIVACY	6 PANEL	
	2'-8"	6'-8"	WOOD		4-7/16"			PULL	6 PANEL	
	2'-8"	6'-8"	WOOD		4-7/16"			PRIVACY	6 PANEL	
	6'-0"	6'-8"	WOOD		4-7/16"			PRIVACY	6 PANEL	
	6'-0"	6'-8"	WOOD		4-7/16"			PULL	6 PANEL	
18	2'-8"	6'-8"	WOOD		4-7/16"			PULL	6 PANEL	
19	2'-8"	6'-8"	WOOD		4-7/16"			PRIVACY	6 PANEL	
20	2'-8"	6'-8"	WOOD		4-7/16"			PRIVACY	6 PANEL	
21		6'-8"	WOOD		4-7/16"			PRIVACY	6 PANEL	
22	2'-8"	6'-8"	WOOD		4-7/16"			PULL	6 PANEL	
		6'-8"	WOOD		4-7/16"			PULL	6 PANEL	
24		6'-8"	WOOD		4-7/16"			PASSAGE		
	the second s	6'-8"	WOOD		4-7/16"			PRIVACY	6 PANEL 6 PANEL	
	the second s	6'-8"	WOOD		4-7/16"			PASSAGE		
	the second s	6'-8"	WOOD		1-7/16"			PASSAGE	6 PANEL	
	and the second se	6'-8"	WOOD		1-7/16"			PASSAGE	6 PANEL	
			1000	4	-7/16"			PRIVACY	6 PANEL 6 PANEL	

3/2/2022

Roger Berg

Berg Reality

Re: House on Railroad St

Roger,

I looked at the house on Railroad St in Evansville with the hopes of remodeling that building. When I opened the front door, a stud from the front wall fell out on the floor. **This wall is unsafe!** In looking at the rest of the building I find that the "ruin" is too great to fix. The foundation has failed in several areas allowing rim boards and sills to rot. This building can't be raised and a new foundation installed because of the unsafe structure above. The front wall has two "hinged" conditions that is making the floor above very unsafe. The only thing holding the second floor up in that room is the exterior sheathing.

You mentioned that if you decide to replace this building with a new one, you will want to remove windows and the new furnace that was installed. I would suggest before you do this you make every effort to stabilize the existing structure. The front wall will need to be braced as this wall is bending into the structure now. You may also have to "shore-up" under the ceiling to help relieve the pressure on the front wall. I would use screws and not nails when doing this work. If studs fall out just by opening the front door I can't imagine what the impact of hammers might do. Be careful I

In all my 50+ years of Architectural work I haven't seen too many buildings designed in this shabby way. Lathe and plaster is what kept this building up all these years. This building was unsafe when it was built.

Jim Helgesen

KAI Architectural Services LLC



ity of Evansville

www.ci.evansville.wi.gov

31 S Madison St Po Box 529 Evansville, WI 53536 (608) 882-226

March 8, 2022

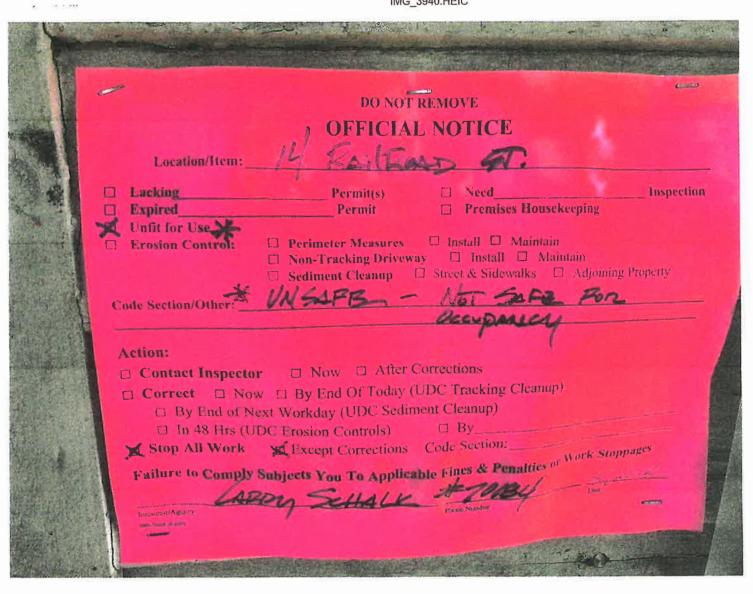
RE: 14 RAILROAD BUILDING BEYOND REASONABLE REPAIR

FOUNDATION: Failed in several areas including porch stoop SILL : Timbers are rotted and have complete failure in some areas WALLS: Rotten and failed in some areas. Unusual construction which is structurally unsafe ROOF: Inadequate construction which is structurally unsafe ELECTRIC: Signs of deterioration and moisture damage – unsafe PLUMBING: Inadequate system needs replacement including sewer and water lateral HVAC: Complete system replacement needed


If you have any questions regarding this letter, please contact Larry Schalk, Building inspector and Code Enforcement at <u>larry.scbalk@ci.evansville.wi.gov</u> or 608-490-3100

Sincerely,

ING_3940.HEIC













COVID-19 Updates: For the most up-to-date information on accessing our services learn more here.



Search...

Q

BROWSE ~ ABOUT **EVENTS** SHOP **MEMBERSHIP** DONATE **PROPERTY RECORD 14 RAILROAD ST Architecture and History Inventory** PRINT EMAIL A FRIEND FACEBOOK TWITTER MORE ... NAMES Historic Name: Other Name: Contributing: Yes Reference Number: 85266 **PROPERTY LOCATION** Location (Address): 14 RAILROAD ST County: Rock City: Evansville Township/Village: Unincorporated Community: Town: Range: Direction: Section: Quarter Section:

Quarter/Quarter Section:

PROPERTY FEATURES

Year Built: Additions: Survey Date: **2006** Historic Use: **house** Architectural Style: **Gabled Ell** Structural System: Wall Material: **Aluminum/Vinyl Siding** Architect: Other Buildings On Site: Demolished?: **No** Demolished Date:

DESIGNATIONS

National/State Register Listing Name: **Evansville Historic District** National Register Listing Date: **11/16/1978** State Register Listing Date: **1/1/1989** National Register Multiple Property Name:

NOTES

Additional Information: FIRST PORTION BUILT PRIOR TO 1871, WING BUILT BETWEEN 1883 AND 1891.

Bibliographic References: BIRD'S EYE VIEW OF EVANSVILLE, WI. MADISON: J. J. STONER, 1883. BIRD'S EYE VIEW OF EVANSVILLE, WI. CHICAGO: CHICAGO LITHOGRAPHING CO., 1871. PLAT BOOK OF ROCK CO., WI. MINNEAPOLIS: C. M. FOOTE & CO., 1891.

RECORD LOCATION

Wisconsin Architecture and History Inventory, State Historic Preservation Office, Wisconsin Historical Society, Madison, Wisconsin

Have Questions?

If you didn't find the record you were looking for, or have other questions about historic preservation, please email us and we can help:

leah.penzkover@wisconsinhistory.org

If you have an update, correction, or addition to a record, please include