NOTICE

Municipal Services Committee

Regular Meeting Tuesday, July 27th, 2021 at 5:00 pm

Meeting will be held in person at the W&L Shop, 15 Old Hwy 92, Evansville, WI. Public may also attend virtually at meet.google.com/wje-xuct-mbr, or by teleconference at +1 (315)-801-9407 then enter conference pin: 863 831 330#

AGENDA

- 1. Call meeting to order
- 2. Roll call.
- 3. Civility Reminder
- 4. Motion to approve the agenda as presented.
- Pg 3-6 5. Motion to waive the reading and approve the minutes as printed from the June 29th, 2021 regular Municipal Services Committee meeting.
 - 6. Citizen appearances other than agenda items.

•

- Pg 7 7. Review of sanitary sewer billing adjustments. (Jan, Apr, Jul, Oct)
- Pg 8-13 a. Motion to approve a lawn watering sewer credit for account 29-9010-01
- Pg 14-17 b. Motion to approve a lawn watering sewer credit for account 31-0018-01
- Pg 18-21 c. Motion to approve a sewer credit in the amount of \$998.30 for account 17-1500-00
- Pg 22-25 d. Motion to approve a sewer credit in the amount of \$830.80 for account 30-6601-00
 - 8. Director's Report
 - a. Parks and Recreation Report
 - b. Water Rate Case (Placeholder)
 - c. EPA Water Risk & Resilience Assessment / Emergency Response Plan
 - d. AMI Project (Placeholder)
 - (1) Current AMI count remaining- Elec: 0 Water: 233
 - e. Lake Leota Dam Repair Update (Placeholder)
 - f. Municipal Services building expansion progress report.
 - g. Dog Park Fence Update
 - 9. City Engineer Report
 - a. Sub-division / Development Update
 - b. Inflow and Infiltration Study (Placeholder)
 - c. Roadway construction & other project updates. (Placeholder)

- First & Second St Projects
- Sidewalks

10. Administrative Staff's Report

- a. Arrears Utility Account Review (Placeholder)
- Pg 26-28 b. Motion to Recommend Two Family Twin Lot Land Divisions on parcels 6-27-533.509, 6-27-533.508, and 6-27-533.518
 - c. West Side Park Progress (Placeholder)

11. WPPI

a. Amy Wanek – ESR Report

12. Old Business

• Youth Center Update

13. New Business

Pg 29 a. Maple Hill Cemetery topics for discussion and possible motion to recommend to Council.

- 14. Upcoming Meeting Date, August 31st, 2021 at 5:00 pm
- 15. Adjourn

James Brooks, Committee Chair

Please turn off all cell phones and electronic devices before meeting commences. If you have any special accessibility issues, please contact Evansville City Hall at 608-882-2266 prior to the scheduled meeting. Thank you.

NOTICE

Municipal Services Committee

Regular Meeting Tuesday, June 29th, 2021 at 5:00 pm

Due to social distancing guidelines this meeting will be conducted via web conference at: meet.google.com/wje-xuct-mbr. The public may also use the teleconference option at +1 (315)-801-9407 then enter conference pin: 863 831 330#

MINUTES

1. Call meeting to order

Meeting called to order 5:01 PM

2. Roll call.

Committee Chair Jim Brooks and Aldermen Gene Lewis in attendance. Also, in attendance were: Dale Roberts DPW, Kerry Lindroth W&L, Donna Hammett, Chad Renly, Julie Roberts, Nick Bubolz Town & Country, Amy Wanek WPPI, Bill Hurley. Aldermen Ben Ladick arrived at 5:19 PM.

- 3. Civility Reminder
- 4. Motion to approve the agenda as presented.

Brooks/Lewis approved 2-0

5. Motion to waive the reading and approve the minutes as printed from the May 25th, 2021 regular Municipal Services Committee meeting.

Brooks/Lewis approved 2-0

6. Motion to waive the reading and approve the minutes as printed from the June 1st, 2021 Special Municipal Services Committee meeting.

Brooks/Lewis approved 2-0

- 7. Citizen appearances other than agenda items.
 - None
- 8. Review of sanitary sewer billing adjustments. (Jan, Apr, Jul, Oct)

Motion to approve a sewer credit in the amount of \$998.30 for account 17-1500-00 Motion to approve a sewer credit in the amount of \$830.80 for account 30-6601-00

Committee would like more account information before approving sewer credits, will add to next month's meeting.

- 9. Director's Report
 - a. Parks and Recreation Report

Renly stated the Ray and crew have been working on getting the Park ready for the 4th of July.

The new 2" water line has been bored in at the upper shelter bathroom. They are looking to tap it tomorrow morning (June 30th), get the plumber in, and depending when Jeremy can get there, hoping to have it up and running by the 4th.

Brooks asked for pool update: pool is filled, repairs seem to be holding.

b. Emergency Action Plan Addition - Load Shedding

Nothing New

c. Water Rate Case (Placeholder)

There have been emails back and forth, we received an email stating that the PSC has gotten all our answers to the questions. Now we are waiting to hear the PSC decision.

d. EPA Water Risk & Resilience Assessment / Emergency Response Plan

Amy from the DNR came in and did an in-house inspection of our records. Everything went fairly well. Amy wants an updated map of our system; this is something that we have been working on. After the work is done on First and Second streets, we will be sending Amy new maps.

New regulations came through the DNR/EPA asking for our Emergency Response Plan, Nick and Chad have been working on this and everything has been submitted.

e. AMI Project (Placeholder)

(1) Current AMI count remaining- Elec: <u>0</u> Water: 263
All the letters were sent and we have gotten a good response from customers so the number of 263 has changed. The PSC is on ok on this Water meter AMI technology change out project.

f. Lake Leota Dam Repair Update (Placeholder).

Cost are being put together for an aesthetic look for the creek wall portion of the dam, they are saying that the cost is going to be high, the engineer from Jewel & Assoc. is recommending a plain concrete wall. If we went with the aesthetic route, every block has to be custom made to fit and, in the winter, could pop off, repairs would be costly. Renly is having them come up with a number to present to the Historical Committee.

g. Municipal Services building expansion progress report.

• Motion to recommend to Common Council the contract with 1848 Construction.

On page 16, 1848 wanted to be protected, if there was a spike in cost of materials that they could submit the change order. Mark Koepp looked at the contact, and he didn't have any problem with the contact once the language was changed in this section.

Brooks made a motion to recommend the contract with 1848 to Common Council, 2nd by Lewis. Motion Carried 3-0

• Sketchworks Architecture office space design proposal discussion.

Additional office space for Utility Clerks staff.

Bill, Jason and Chad sat down and talked about the possibility of moving the Billing clerks down to the shop. It would be a 20x50 office area. Brooks stated the in light of the financial discussion, we are not ready to spend \$17,000 until we have a handle on what the future on the Municipal Services will be. Project needs to be put off for now.

h. Dog Park Fence Update

The fence is ready to go, Town & Country is going to be surveying a 30 foot off set of the property lines. Should be open by August 1st.

i. W&L adjacent property (6936 N Old Hwy 92)

Renly stated as an fyi that the resident contacted him and let him know that they are open to the possibility of the City purchasing their piece of land.

10. City Engineer Report

a. Sub-division / Development Update

Brian has been working with the developers, kicking that along. Brian's next big task will be reviewing the Dollar General flood plans.

b. Inflow and Infiltration Study (Placeholder)

Still waiting for an adequate amount of rain to test the system.

c. Roadway construction & other project updates. (Placeholder)

• First & Second St Projects

Progress is being made; they will be bringing in extra crews to help catch up from the recent rain. The crew should be adjacent to the school this week and next will be bring a road crew next week to start reconstructing Second St, and getting it all ready for curb and gutter in the next couple of weeks.

Sidewalks

On Hold, due to the 4th of July. Will restart after the holiday.

11. Administrative Staff's Report

a. Discussion and motion to recommend to Council approval of the contract with Ehlers Public Finance Advisors for a Stormwater Utility Rate Study.

Our expenses are out pacing our revenues and it's become a problem, it is impacting the borrowing we are going to be doing. We are unable to do a revenue bonds and our revenues don't meet the coverage requirement for the stormwater part. Ehlers stated that we do need to increase our stormwater rates.

Ladick made a motion to recommend to Council to approve the contract with Elhers Public Finance Advisors for Stormwater Rate Study, 2nd by Lewis. Motion carries 3-0

b. Non-Collectable Utility Accounts Review (Placeholder)

Non-Collectables are down from April to present.

c. West Side Park Progress (Placeholder)

Nothing new

12. WPPI

a. Amy Wanek – ESR Report

Amy has received 2 new solar applications

Amy has been able to touch base with some key accounts.

PSC has pushed back the Renewable Energy Block Rate from July 1 to Aug 1. At this time customers will be able to choose to get a green rate for \$2.00. WPPI is working on marketing materials.

13. Old Business

• Youth Center Update

The floors are ripped out, Dale will be picking out vinyl flooring. Home Depot is getting us a quote on indoor/outdoor carpeting, still waiting for that.

• Holiday Lights

Committee has decided to go with the larger lights, 2 different designs. Total quote \$18,886. Tourism has committed \$5,000, Economic Develop \$4,500 (with consent of the Council) possible CTC fund from Customer Service & Branding, this is the biggest fund. Brooks is hoping to get some money from CS&B. We have some time, will not see a bill until the end of year.

14. New Business

None

15. Upcoming Meeting Date, July 27th, 2021 at 5:00 pm In Person Meeting

16. Adjourn

6:09 pm

James Brooks, Committee Chair

Please turn off all cell phones and electronic devices before meeting commences. If you have any special accessibility issues, please contact Evansville City Hall at 608-882-2266 prior to the scheduled meeting. Thank you.

Sewer Credits for the Municipal Services Committee

D - :	Account	Total Overage	Percentage	Credit	al Services Committee
Date	Number	Amount	Used	Amount	Reason for Credit
	18-2475-01	784	100%	\$ 	Running Hose
	20-1280-19	600	75%	\$	Running Toilet
	17-1500-00	14100	100%	\$ (944 70)	Broken Pipe
	30-6601-00	12400	100%	\$	
	16-7710-02	690	75%	\$ (36.48)	Water Softener recycling over and over. Now fixed Running Toilet
	17-3640-02	623	75%	\$ (32.94)	Running Toilet
	11-2400-00	215	100%	\$	Running Hose
6/1/2021	14-2820-12	1447	75%	\$	Running Toilet
			75%	\$ (70.51)	Kullillig Follet
			100%	\$ -	
			100%	\$ 	P. Committee of the Com
			75%	\$ 	
				\$	
				\$ 	
				\$	
				\$ 	
				\$	Tr.
				\$ 	
				\$ -	
				\$	
				\$ *	
				\$ 	
				\$ 	
				\$ 	
				\$	
				\$ <u>=</u>	
				\$ 	
				\$ 	
				\$ 	
				\$:3	



CITY OF EVANSVILLE

Consent to Disclose Form

City Hall 31 S. Madison St PO Box 529 Evansville, WI 53536

Requesting Entity Name: Evansville Water and Light
Contact Person: Kim Dienberg or Donna Hammett
Mailing Address:31 S Madison St, PO Box 529, Evansville, WI 53536
Phone:608-882-2266 Fax: 608-882-2282_ Email: _kim.dienberg@ci.evansville.wi.gov on
donna.hammett@ci.evansville.wi.gov
INFORMATION REQUESTED
The person or entity identified above requests customer information, including billing and
usage data related to: ☐electric; ☐water; ✓ sewer; or ☐ all services provided by the utility.
Such information includes your account balance, payment history and total use per billing
period. The information provided by the utility may include any other information regarding
your account contained in utility records.
Contains Free and All 15
Customer Explanation/Need for review:
Greetings, I am looking to get a sewer credit on my water bill. My home was built in
2019 and I did receive a credit last year. I am asking for another credit as my builder did a very poor job putting in my lawn and I am having to do multiple re-seedings
and fertilizer applications in hopes of getting my lawn at an acceptable level of
coverage and growth throughout my whole yard. Because of this and the dry
conditions, I have been having to water a lot more.
, and the state of
I appreciate your time and attention to this.

CUSTOMER'S CONSENT

Your information is treated as private by the utility and can only be disclosed as permitted by Wis. Stat. § 196.137. You are not required to authorize the disclosure of your customer information, and your decision not to authorize the disclosure will not affect your utility service.

By signing this form you acknowledge and agree that you are the customer(s) of record for this account and that you authorize the utility to disclose your customer information to the requesting entity listed on this form. This consent is valid until you terminate your service, or withdraw consent by sending a written request with your name and service address to the utility at the address specified at the top of this form. You may terminate this consent at any time.

Please complete this form and return it to the utility by ma	il, email, or fax as listed above:
	NUMBER:
SERVICE ADDRESS: 459 Hickory St	
SIGNATURE OF CUSTOMER(S): ALSSA Crain	7/20/2021
SIGNATURE OF CUSTOMER(S):	DATE:
Office Personnel Only	8
On the date/ the	reviewed this account
information and determined:	
Attest:	

Customer History - ANN, CUSTOMER HISTORY 8,5 X 11 SELECT COLUMNS Report Dates: 01/01/2021 - 06/30/2021

Page: 1 Jul 20, 2021 01:44PM

29-9010-01

CRAIN, ALYSSA

459 HICKORY ST

Account Summary:

Period	ELEC MET	E BASE R	СТС	WT BASE	WTR USA	SW BASE	SW USE	PUB FIRE	STWTR	SLTAX	Billings	Payments	Billing Adjustments	Other	Balance
12/31/2020															88.92
01/31/2021	*	7:00	1.14	10.50	14,24	13.00	29.35	3.94	4.88	2	132.52	154.74 -	15/1	- 2	66.70
02/28/2021		7.00	1.14	10.50	11.86	13.50	25.73	3.94	4.88		122.70	132,52 -	F#10	-	56.88
03/31/2021	•	7.00	1.14	10.50	16.22	13.50	35.18	3.94	4.88		138,63	122.70 -	360	*	72.81
04/30/2021	2	7.00	1.14	10.50	24.93	13.50	54.07	3.94	4.88	2.37	158,48	138.63 -			92,66
05/31/2021	€	7.00	1.14	10.50	25.55	13.50	55,41	3.94	4.88	2,57	164.17	158,48 -	, ** 0		98.35
06/30/2021	**	7.00	1.14	10.50	42.39	13.50	92.07	3.94	4,88	3.57	236,88	164.17 -	@n	4	171.06
							-								
Totals:	_	42.00	6.84	63,00	135.19	80.50	291.81	23.64	29:28	8.51	- 953.38	871.24 -		54	
													=		

Metered Services:

ELEC METER Current Rate: 1011 ELECTRIC AMI REG RG1

Period Date	Read Date	Meter ID	Begin Read	End Read	Usage	Multiplier	Amount	Status
01/31/2021	01/29/2021	8420180396	2,666	2,844	178	1.0000		
02/28/2021	02/25/2021	8420180396	2,844	2,991	147	1.0000		
03/31/2021	03/29/2021	8420180396	2,991	3,151	160	1.0000		
04/30/2021	04/29/2021	8420180396	3,151	3,281	130	1.0000		
05/31/2021	05/28/2021	8420180396	3,281	3,403	122	1.0000	21	
06/30/2021	06/28/2021	8420180396	3,403	3,574	171	1.0000		
		7.		2				
Totals:					908		3	
							$\overline{}$	

Non-Metered Services:

E BASE RES Current Rate Number: 1101

ELECTRIC BASE - RESIDENTIA CTC

Current Rate Number: 8101

CTC (RG1)

Customer History - ANN. CUSTOMER HISTORY 8,5 X 11 SELECT COLUMNS

Page: 2 Jul 20, 2021 01:44PM

Report Dates: 01/01/2021 - 06/30/2021

	Status	Amount	Usage	Period	Status	Amount	Usage	Period
		1.14	55	01/31/2021		7.00	0	01/31/2021
		1.14	51	02/28/2021		7.00	0	02/28/2021
		1.14	53	03/31/2021		7.00	0	03/31/2021
		1.14	43	04/30/2021		7,00	0	04/30/2021
		1.14	47	05/31/2021		7.00	0	05/31/2021
		1.14	65	06/30/2021		7.00	0	06/30/2021
	:	6.84	315	3		42.00	0	Totals:
RESIDENTIAL	WATER USAGE	per: 10201 \	rent Rate Numb	WTR USAGE Cur	WATER - 5/8 INCH - RESIDENTI	e Number: 10101	Current Rate	WT BASE
	Status	Amount	Usage	Period	Status	Amount	Usage	Period
		14.24	438	01/31/2021		10.50	0	01/31/2021
		11.86	365	02/28/2021		10,50	0	02/28/2021
		16,22	499	03/31/2021		10.50	0	03/31/2021
		24.93	767	04/30/2021		10,50	0	04/30/2021
		25.55	786	05/31/2021		10,50	0	05/31/2021
		42,39	1,306	06/30/2021		10.50	0	06/30/2021
		135.19	4,161			63.00	0	Totals:
			V)					
RESIDENTIAL	SEWER USAGE	oer: 13201	rent Rate Numb	SW USE Cur	SEWER BASE RES - 5/8 an 3/4 I	e Number: 13101	Current Rate	SW BASE
	Status	Amount	Usage	Period	Status	Amount	Usage	Period
		29.35	438	01/31/2021		13,00	0	01/31/2021
		25.73	365	02/28/2021		13.50	0	02/28/2021
		35.18	499	03/31/2021		13,50	0	03/31/2021
		54.07	767	04/30/2021		13.50	0	04/30/2021
				05/04/0004		13.50	0	05/31/2021
		55.41	786	05/31/2021				
		55.41 92.07	786 1,306	06/30/2021		13,50	0	06/30/2021

Customer History - ANN. CUSTOMER HISTORY 8.5 X 11 SELECT COLUMNS Report Dates: 01/01/2020 - 12/31/2020

Page: 2 29-9010-01 Jul 20, 2021 01:46PM CRAIN, ALYSSA 459 HICKORY ST Period Date Read Date (Continued) Meter ID Begin Read End Read Usage Multiplier Amount Status Totals: 7,986

Non-Metered Services:

WT BASE Current Rate Number: 10101 WATER - 5/8 INCH - RESIDENTI WTR USAGE Current Rate Number: 10201 WATER USAGE - RESIDENTIAL

Period	Usage	Amount	Status		WTR USAGE Cu	rrent Rate Num	ber: 10201	WATER USAGE - I
01/31/2020	0	10.00			Period	Usage	Amount	Status
02/29/2020	0	10.50			01/31/2020	434	13.89	
03/31/2020	0	10.50			02/29/2020	437	14.20	
04/30/2020 05/31/2020	0	10,50			03/31/2020	468	15.21	
06/30/2020	0	10.50			04/30/2020	499	16.22	
07/31/2020	0	10.50			05/31/2020	637	20.70	
08/31/2020	0	10.50			06/30/2020	1,437	45.54	
09/30/2020	0	10.50			07/31/2020	654	21.26	
10/31/2020	0	10.50			08/31/2020 09/30/2020	1,276	41.47	
11/30/2020	0	10.50 10.50			10/31/2020	725	23.56	
12/31/2020	0	10.50			11/30/2020	494	16.06	
		10.00			12/31/2020	438 487	14.24	
Totals:	0	125,50				40/	15.83	
						7,986	258.18	
SW BASE C	urrent Rate No	Imbor: 12404		121				

SW BASE Current Rate Number: 13101 SEWER BASE RES - 5/8 an 3/4 I SW USE Current Rate Number: 13201 SEWER USAGE - RESIDENTIAL

Period	Usage	Amount	Status	Cui	Terit Kate Num	ber: 13201	SEWER USAGE - RESI	IDENTIAL		
01/31/2020	0	13,00		Period	Usage	Amount	Status			
02/29/2020 03/31/2020 04/30/2020 05/31/2020 06/30/2020	0 0 0 0	13.00 13.00 13.00 13.00 13.00		01/31/2020 02/29/2020 03/31/2020 04/30/2020 05/31/2020	434 437 468 499 637	27.13 29.28 31.36 33.43 42.68				
				<mark>06/30/2020</mark>	1,437	96.28	Billing Adj	made c	redit -1	64.86

Customer History - ANN. CUSTOMER HISTORY 8.5 X 11 SELECT COLUMNS

Page: 3 Jul 20, 2021 01:46PM

Report Dates: 01/01/2020 - 12/31/2020

(Continued)

29-9010-01	CRAIN, ALYSSA		459 HICKORY ST								
	N	Amount	Status		Period	Usage	Amount	Status			
Period	Usage -	Allount			07/31/2020	469	31.42				
07/31/2020	0	13.00			08/31/2020	469	31.42		**		
08/31/2020	0	13.00			09/30/2020	725	48.58				
09/30/2020	0	13.00			10/31/2020	494	33.10			*/	
10/31/2020	0	13.00			11/30/2020	438	29.35		,100		
11/30/2020	0	13.00			12/31/2020	487	32,63				
12/31/2020	0	13.00									
						6,994	466.66				
Totals:	0	156.00									
Totals.											



CITY OF EVANSVILLE

Consent to Disclose Form

City Hall 31 S. Madison St PO Box 529 Evansville, WI 53536

Customer Explanation/Need for review:

your account contained in utility records.

WE MOUED INTO OUR NEW
HOME JUNE 2020. HAD HAUG
WORK DONE IN BACK YARD
WHICH LEFT OUR PROPERTY
WITH OUT A SLOPE. WE ALSO
HAO 2 HOUSES TO CARE FOR
AND DIDNOT GET LAWN
PROPERLY WATERED, WE ARE
HANING ANEWLAWN PUTIN LAST WEEK

31 S. Madison St, Evansville WI 53536 / Phone 608.882.2266 / Fax 608.882.2282 www.ci.evansville.wi.gov

INTOIST WEEK OF JULY

CUSTOMER'S CONSENT

Your information is treated as private by the utility and can only be disclosed as permitted by Wis. Stat. § 196.137. You are not required to authorize the disclosure of your customer information, and your decision not to authorize the disclosure will not affect your utility service.

By signing this form you acknowledge and agree that you are the customer(s) of record for this account and that you authorize the utility to disclose your customer information to the requesting entity listed on this form. This consent is valid until you terminate your service, or withdraw consent by sending a written request with your name and service address to the utility at the address specified at the top of this form. You may terminate this consent at any time.

Please complete this form and return it to the utility by mail	, email, or lax as listed above.
CUSTOMER NAME: Ken & Donna Nelson ACCOUNT N	11-0018-01
SERVICE ADDRESS: 23 N Windmill Ridge Rd	
	DATE:
NATURE OF CUSTOMER(S): Norma holon DATE: 6-28-21 NATURE OF CUSTOMER(S): Normath Norma DATE: 6-28-21 Office Personnel Only	
Office Personnel Only	
On the date/ the	reviewed this account
information and determined:	
Attest:	

Customer History - ANN. CUSTOMER HISTORY 8.5 X 11 SELECT COLUMNS Report Dates: 05/01/2020 - 06/30/2021

Page: 1 Jul 15, 2021 03:41PM

31-0018-01

NELSON, KEN & DONNA

23 N WINDMILL RIDGE RD

Account Summary:

Period	W METER	WT BASE	WTR USA	SW BASE	SW USE	Billings	Payments	Billing Adjustments	Other	Balance
04/30/2020										140
05/31/2020	1.00		: ::	350	5 0);	(⊕)		·	(*)	
06/30/2020		8.05	4.58	9,97	9.45	71.12		S76	(#S	71.12
07/31/2020	12	10.50	23.82	13.00	16,75	161.01	71,12 -		1	161.01
08/31/2020	94	10.50	31.46	13.00	16.75	169.95	161.01 -	0.00	(2)	169.95
09/30/2020		10.50	16.19	13.00	16.75	144.14	169.95 -	320	(¥)	144.14
10/31/2020	(* :	10.50	25.03	13.00	51.59	173,63	144.14 -	560	(*)	173.63
11/30/2020		10.50	20.77	13.00	42.81	154.26	173.63 -	(96)	(2)	154.26
12/31/2020	(E	10.50	19.73	13.00	40.67	163.75	154.26 -		353	163,75
01/31/2021	196		18.36	13.00	37,86	151.42	163.75 -	3	3	151.42
02/28/2021	5#3	10.50	15.47	13.50	33.56	139.76	151.42 -	120	12	139.76
03/31/2021		10,50	18.17	13.50	39.41	149.92	139.76 -	· ·	(*)	149.92
04/30/2021	250	10.50	19.37	13.50	42.02	150,25	149.92 -		(#V)	150.25
05/31/2021	•	10,50	16.25	13.50	35,25	134.04	150.25 -	15/	20	134.04
06/30/2021		10,50	21.19	13,50	45.97	178.57	134.04 -			178,57
Totals		134.05	250.39	168.47	428.84	1,941.82	1,763.25 -		3#31	

Metered Services:

W METER Current Rate: 10003 WATER USAGE CU FT

Period Date	Read Date	Meter ID	Begin Read	End Read	Usage	Multiplier	Amount	Status
06/30/2020	06/08/2020	8486785548	0	0	- 0	1.0000		
06/30/2020	06/26/2020	8486785548	0	141	= 141	1.0000		*
07/31/2020	07/24/2020	8486785548	141	874	7:33	1.0000		
08/31/2020	08/25/2020	8486785548	874	1,842	968	1.0000		
09/30/2020	09/25/2020	8486785548	1,842	2,340	498	1.0000		
10/31/2020	10/26/2020	8486785548	2,340	3,110	770	1.0000		
11/30/2020	11/25/2020	8486785548	3,110	3,749	639	1_0000		
12/31/2020	12/29/2020	8486785548	3,749	4,356	607	1.0000		
01/31/2021	01/29/2021	8486785548	4,356	4,921	565	1.0000		
02/28/2021	02/26/2021	8486785548	4,921	5,397	476	1.0000		

Customer History - ANN. CUSTOMER HISTORY 8.5 X 11 SELECT COLUMNS

Report Dates: 05/01/2020 - 06/30/2021

Page: 3 Jul 15, 2021 03:41PM

06/30/2020 0 9.97 Conn 06/30/2020 141 9.45 Conn 07/31/2020 0 13.00 Conn 07/31/2020 250 16.75 Conn 08/31/2020 0 13.00 Conn 08/31/2020 250 16.75 Conn 09/30/2020 0 13.00 Conn 09/30/2020 250 16.75 Conn 10/31/2020 0 13.00 Conn 10/31/2020 770 51.59 Conn 11/30/2020 0 13.00 Conn 11/30/2020 639 42.81 Conn 12/31/2020 0 13.00 Conn 12/31/2020 607 40.67 Conn 01/31/2021 0 13.00 Conn 01/31/2021 565 37.86 Conn 02/28/2021 0 13.50 Conn 02/28/2021 476 33.56 Conn 04/30/2021 0 13.50 Conn 03/31/2021 559 39.41 Conn </th <th>Period</th> <th>Usage</th> <th>Amount</th> <th>Status</th> <th>Period</th> <th>Usage</th> <th>Amount</th> <th>Status</th>	Period	Usage	Amount	Status	Period	Usage	Amount	Status
06/30/2020 0 9.97 Conn 06/30/2020 141 9.45 Conn 07/31/2020 0 13.00 Conn 07/31/2020 250 16.75 Conn 08/31/2020 0 13.00 Conn 08/31/2020 250 16.75 Conn 09/30/2020 0 13.00 Conn 09/30/2020 250 16.75 Conn 10/31/2020 0 13.00 Conn 10/31/2020 770 51.59 Conn 11/30/2020 0 13.00 Conn 11/30/2020 639 42.81 Conn 12/31/2020 0 13.00 Conn 12/31/2020 607 40.67 Conn 01/31/2021 0 13.00 Conn 01/31/2021 565 37.86 Conn 02/28/2021 0 13.50 Conn 02/28/2021 476 33.56 Conn 04/30/2021 0 13.50 Conn 03/31/2021 559 39.41 Conn </td <td>05/31/2020</td> <td>0</td> <td></td> <td>Conn</td> <td>05/31/2020</td> <td>0</td> <td></td> <td>Conn</td>	05/31/2020	0		Conn	05/31/2020	0		Conn
07/31/2020 0 13.00 Conn 07/31/2020 250 16.75 Conn 08/31/2020 0 13.00 Conn 08/31/2020 250 16.75 Conn 09/30/2020 0 13.00 Conn 09/30/2020 250 16.75 Conn 10/31/2020 0 13.00 Conn 10/31/2020 770 51.59 Conn 11/30/2020 0 13.00 Conn 11/30/2020 639 42.81 Conn 12/31/2020 0 13.00 Conn 12/31/2020 607 40.67 Conn 01/31/2021 0 13.00 Conn 01/31/2021 565 37.86 Conn 02/28/2021 0 13.50 Conn 02/28/2021 476 33.56 Conn 03/31/2021 0 13.50 Conn 03/31/2021 559 39.41 Conn 04/30/2021 0 13.50 Conn 04/30/2021 596 42.02 Conn	06/30/2020	0	9.97	Conn	06/30/2020	141	9.45	
08/31/2020 0 13.00 Conn 08/31/2020 250 16.75 Conn 09/30/2020 0 13.00 Conn 09/30/2020 250 16.75 Conn 10/31/2020 0 13.00 Conn 10/31/2020 770 51.59 Conn 11/30/2020 0 13.00 Conn 11/30/2020 639 42.81 Conn 12/31/2020 0 13.00 Conn 12/31/2020 607 40.67 Conn 01/31/2021 0 13.00 Conn 01/31/2021 565 37.86 Conn 02/28/2021 0 13.50 Conn 02/28/2021 476 33.56 Conn 03/31/2021 0 13.50 Conn 03/31/2021 559 39.41 Conn 04/30/2021 0 13.50 Conn 04/30/2021 596 42.02 Conn	07/31/2020	0	13.00	Conn	07/31/2020	250	16.75	Conn
09/30/2020 0 13.00 Conn 09/30/2020 250 16.75 Conn 10/31/2020 0 13.00 Conn 10/31/2020 770 51.59 Conn 11/30/2020 0 13.00 Conn 11/30/2020 639 42.81 Conn 12/31/2020 0 13.00 Conn 12/31/2020 607 40.67 Conn 01/31/2021 0 13.00 Conn 01/31/2021 565 37.86 Conn 02/28/2021 0 13.50 Conn 02/28/2021 476 33.56 Conn 03/31/2021 0 13.50 Conn 03/31/2021 559 39.41 Conn 04/30/2021 0 13.50 Conn 04/30/2021 596 42.02 Conn	08/31/2020	0	13.00	Conn	08/31/2020	250		
11/30/2020 0 13.00 Conn 11/30/2020 639 42.81 Conn 12/31/2020 0 13.00 Conn 12/31/2020 607 40.67 Conn 01/31/2021 0 13.00 Conn 01/31/2021 565 37.86 Conn 02/28/2021 0 13.50 Conn 02/28/2021 476 33.56 Conn 03/31/2021 0 13.50 Conn 03/31/2021 559 39.41 Conn 04/30/2021 0 13.50 Conn 04/30/2021 596 42.02 Conn	09/30/2020	0	13.00	Conn	09/30/2020	250		Conn
12/31/2020 0 13.00 Conn 12/31/2020 607 40.67 Conn 01/31/2021 0 13.00 Conn 01/31/2021 565 37.86 Conn 02/28/2021 0 13.50 Conn 02/28/2021 476 33.56 Conn 03/31/2021 0 13.50 Conn 03/31/2021 559 39.41 Conn 04/30/2021 0 13.50 Conn 04/30/2021 596 42.02 Conn	10/31/2020	0	13.00	Conn	10/31/2020	770	51.59	Conn
12/31/2020 0 13.00 Conn - 12/31/2020 607 40.67 Conn 01/31/2021 0 13.00 Conn 01/31/2021 565 37.86 Conn 02/28/2021 0 13.50 Conn 02/28/2021 476 33.56 Conn 03/31/2021 0 13.50 Conn 03/31/2021 559 39.41 Conn 04/30/2021 0 13.50 Conn 04/30/2021 596 42.02 Conn	11/30/2020	0	13.00	Conn	11/30/2020	639	42.81	Conn
02/28/2021 0 13.50 Conn 02/28/2021 476 33.56 Conn 03/31/2021 0 13.50 Conn 03/31/2021 559 39.41 Conn 04/30/2021 0 13.50 Conn 04/30/2021 596 42.02 Conn	12/31/2020	0	13.00	Conn	12/31/2020	607	40.67	Conn
03/31/2021 0 13.50 Conn 03/31/2021 559 39.41 Conn 04/30/2021 0 13.50 Conn 04/30/2021 596 42.02 Conn	01/31/2021	0	13.00	Conn	01/31/2021	565	37.86	Conn
03/31/2021 0 13.50 Conn 03/31/2021 559 39.41 Conn 04/30/2021 0 13.50 Conn 04/30/2021 596 42.02 Conn	02/28/2021	0	13.50	Conn	02/28/2021	476	33.56	Conn
04/30/2021 0 13.50 Conn 04/30/2021 596 42.02 Conn	03/31/2021	0	13.50	Conn	03/31/2021	559		
05/04/0004	04/30/2021	0	13.50	Conn	04/30/2021	596		
	05/31/2021	0	13.50	Conn	05/31/2021	500	35.25	Conn
00/00/0004	06/30/2021	0	13,50	Conn	06/30/2021	652		Conn
Totals: 0 168.47 6,255 428.84	Totals:	0	168.47		×-	6 255	400.04	

Please Return ASAP... by June 28+h



CITY OF EVANSVILLE Consent to Disclose Form

City Hall 31 S. Madison St PO Box 529 Evansville, WI 53536

Requesting Entity Name:Evansville Water and Light
Contact Person:Kim Dienberg or Donna Hammett
Mailing Address:31 S Madison St, PO Box 529, Evansville, WI 53536
Phone:608-882-2266 Fax: 608-882-2282_ Email:
donna.hammett@ci.evansville.wi.gov
INFORMATION REQUESTED
The person or entity identified above requests customer information, including billing and
usage data related to: electric; water; sewer; or all services provided by the utility.
Such information includes your account balance, payment history and total use per billing
period. The information provided by the utility may include any other information regarding
your account contained in utility records.

Customer Explanation/Need for review:

Doter wall water pipe had Dorst and was undetected for a couple days causing considerable water change to the boileby which is now in the process of repair. The water had been detected on March 6 2021 and then shot off.

CUSTOMER'S CONSENT

Your information is treated as private by the utility and can only be disclosed as permitted by Wis. Stat. § 196.137. You are not required to authorize the disclosure of your customer information, and your decision not to authorize the disclosure will not affect your utility service.

By signing this form you acknowledge and agree that you are the customer(s) of record for this account and that you authorize the utility to disclose your customer information to the requesting entity listed on this form. This consent is valid until you terminate your service, or withdraw consent by sending a written request with your name and service address to the utility at the address specified at the top of this form. You may terminate this consent at any time.

Customer History - ANN, CUSTOMER HISTORY 8.5 X 11 SELECT COLUMNS

Report Dates: 01/01/2021 - 06/30/2021

Page: 1 Jul 20, 2021 09:17AM

17-1500-00

ALLEN-MEREDITH FUNERAL HOME

103 W MAIN ST

Account Summary:

Period	W METER	WT BASE	WTR USA	SW BASE	SW USE	Billings	Payments	Billing Adjustments	Other	Balance
12/31/2020										
01/31/2021		10.50		13.00	16	60.48	60.70			23.50
02/28/2021		10,50	267.85	13.50	754.35	5,000	63.78 -	*	-	20,20
03/31/2021						1,081.86	60.48 -		1063	1,041.58
		10.50	351.85	13.50	1,001.10	1,493.89	1,081.86 -		35	1,453.61
04/30/2021	-	10.50	1.5	13,50	19E	58.64	1,493,89 -	12	1.47	18.36
05/31/2021		10.50	020	13.50	92	70.99	58.64 -	98	027	30.71
06/30/2021	-	10.50	12	13.50		65,16	70.99 -	(#I	Viei	24.88
Totals:		63,00	619.70	80.50	1,755.45	2,831.02	2,829.64 -			

Metered Services:

Period Date	Read Date	Meter ID	Begin Read	End Read	Usage	Multiplier	Amount	Status
01/31/2021	01/28/2021	58450182	456	456	0	100.0000		
02/28/2021	02/26/2021	58450182	456	563	10,700	100.0000		
03/31/2021	03/29/2021	58450182	563	705	14,200	100.0000		
04/30/2021	04/30/2021	58450182	705	705	. 0	100.0000		
05/31/2021	05/28/2021	58450182	705	705	0	100.0000		
06/30/2021	06/25/2021	58450182	705	705	0	100.0000		
Totals:					24,900		28	
				1.5				

Non-Metered Services:

WT BASE

Current Rate Number: 10121 WATER - 5/8 INCH - COMMERCI WTR USAGE Current Rate Number: 10221 WATER USAGE - COMMERCIAL

Customer History - ANN, CUSTOMER HISTORY 8.5 X 11 SELECT COLUMNS

Report Dates: 01/01/2021 - 06/30/2021

Page: 2 Jul 20, 2021 09:17AM

Period	Usage	Amount	Status		Period	Usage	Amount	Status				 2021 09:17AM
01/31/2021	0	10,50			01/31/2021			· ·	=			
02/28/2021	0	10.50				0	*			¥1		
03/31/2021	0	10.50			02/28/2021	10,700	267.85					
04/30/2021	0	10.50			03/31/2021	14,200	351.85					
05/31/2021	≅ 0	10.50			04/30/2021	0	5					
06/30/2021	0	10.50			05/31/2021	0	2					
					06/30/2021	0	3.85					
Totals:		63.00				24,900	619.70			~		
					-							
SW BASE	Current Rate	Number: 13121	SEWER BAS	SE COM - 5/8 or 3/4	I SW USE Cum	ent Rate Numb	per: 13221 S	SEWER USAGE	E - COMMERCIAL			
SW BASE Period	Current Rate	Number: 13121 Amount	SEWER BAS	SE COM - 5/8 or 3/4	I SW USE Curr Period	rent Rate Numb			E - COMMERCIAL			J 8
	Usage —	Amount		SE COM - 5/8 or 3/4	Period		er: 13221 S	SEWER USAGE	E - COMMERCIAL			J 8
Period	Usage	Amount		SE COM - 5/8 or 3/4	Period -				E - COMMERCIAL			3 2
Period	Usage 0 0	Amount 13.00 13.50		SE COM - 5/8 or 3/4	Period 01/31/2021 02/28/2021	Usage -			E - COMMERCIAL			J &
Period	Usage 0 0 0 0	13.00 13.50 13.50		SE COM - 5/8 or 3/4	Period 01/31/2021 02/28/2021 03/31/2021	Usage 0	Amount		E - COMMERCIAL			
Period 01/31/2021 02/28/2021 03/31/2021 04/30/2021	Usage 0 0 0 0 0 0 0 0 0 0 0 0 0 0 0 0 0 0 0	13.00 13.50 13.50 13.50		SE COM - 5/8 or 3/4	Period 01/31/2021 02/28/2021	Usage 0 10,700	Amount - 754.35		E - COMMERCIAL			2 8
Period 01/31/2021 02/28/2021 03/31/2021 04/30/2021 05/31/2021	Usage 0 0 0 0 0 0 0 0 0 0 0 0 0 0 0 0 0 0 0	13.00 13.50 13.50 13.50 13.50		SE COM - 5/8 or 3/4	Period 01/31/2021 02/28/2021 03/31/2021	Usage 0 10,700 14,200	754.35 1,001.10		E - COMMERCIAL			2 4
Period 01/31/2021 02/28/2021 03/31/2021 04/30/2021	Usage 0 0 0 0 0 0 0 0 0 0 0 0 0 0 0 0 0 0 0	13.00 13.50 13.50 13.50		SE COM - 5/8 or 3/4	Period 01/31/2021 02/28/2021 03/31/2021 04/30/2021	0 10,700 14,200 0	754.35 1,001.10		E - COMMERCIAL			

Please Return ASAP ... by June 28th



CITY OF EVANSVILLE Consent to Disclose Form

City Hall 31 S. Madison St PO Box 529 Evansville, WI 53536

Requesting Entity Name:Evansville Water and Light
Contact Person:Kim Dienberg or Donna Hammett
Mailing Address:31 S Madison St, PO Box 529, Evansville, WI 53536
Phone:608-882-2266 Fax: 608-882-2282_ Email:
donna.hammett@ci.evansville.wi.gov
INFORMATION REQUESTED
The person or entity identified above requests customer information, including billing and
usage data related to: electric; water; sewer; or all services provided by the utility.
Such information includes your account balance, payment history and total use per billing
period. The information provided by the utility may include any other information regarding
your account contained in utility records.
Customer Explanation/Need for review: WATEL SETENER FAILURE RESULTED IN A ZXCESS WATER YSAGE FOR SELIKE PERIOD 3/31/2021 - 4/30/2021 / BILL DATE OF 5/8/2021.

CUSTOMER'S CONSENT

Your information is treated as private by the utility and can only be disclosed as permitted by Wis. Stat. § 196.137. You are not required to authorize the disclosure of your customer information, and your decision not to authorize the disclosure will not affect your utility service.

By signing this form you acknowledge and agree that you are the customer(s) of record for this account and that you authorize the utility to disclose your customer information to the requesting entity listed on this form. This consent is valid until you terminate your service, or withdraw consent by sending a written request with your name and service address to the utility at the address specified at the top of this form. You may terminate this consent at any time.

Please complete this form and return it to the utili	ity by mail, email, or fax as listed above:
CUSTOMER NAME: hopecky's Piggly Wiggly	ACCOUNT NUMBER: 30-6601-00
SERVICE ADDRESS: 8 County Rd M	
SIGNATURE OF CUSTOMER(S):	DATE: 72021
SIGNATURE OF CUSTOMER(S):	
Office Person	nel Only
On the date / / the	reviewed this account
information and determined:	
Attest:	

Customer History - ANN. CUSTOMER HISTORY 8.5 X 11 SELECT COLUMNS

Report Dates: 01/01/2021 - 06/30/2021

Page: 2 Jul 20, 2021 09:24AM

Period	Usage -	Amount	Status	Period	Usage	Amount	Status			
1/31/2021	0	37.00		01/31/2021	4,000	107.05				
02/28/2021	0	37.00		02/28/2021	4,000 4,100					
03/31/2021	0	37.00		03/31/2021		109.45				
04/30/2021	0	37.00		04/30/2021	4,300	114.25				
5/31/2021	0	37.00			16,600	409.45				
6/30/2021	0	37.00		05/31/2021	3,000	83.05				
9				06/30/2021	3,500	95.05				
Totals:	0	222.00			35,500	918.30				
/ BASE	Current Rate I	Number: 13156	SEWER BASE IND - 2 IN	SW USE Cun	rent Rate Numb	er: 13251 S	SEWER USAGE - I	DUSTRIAL		
	Current Rate I	Number: 13156 Amount	SEWER BASE IND - 2 IN	SW USE Curi Period	rent Rate Numb	er: 13251 S	GEWER USAGE - I	= DUSTRIAL		
Period -	Usage	Amount		Period	Usage	Amount	-	= DUSTRIAL .″		
Period /31/2021		Amount -		Period 01/31/2021	Usage 4,000	Amount 268.00	-	DUSTRIAL		
Period /31/2021 /28/2021	Usage 0	Amount 104.00 108.00		Period 01/31/2021 02/28/2021	4,000 4,100	Amount 268.00 289.05	-	DUSTRIAL		
Period 1/31/2021 2/28/2021 3/31/2021	Usage 0 0	Amount 104.00 108.00 108.00		Period 01/31/2021 02/28/2021 03/31/2021	4,000 4,100 4,300	Amount 268.00 289.05 303.15	-	DUSTRIAL		
Period 1/31/2021 2/28/2021 3/31/2021 4/30/2021	Usage 0 0 0 0	104.00 108.00 108.00 108.00		Period 01/31/2021 02/28/2021 03/31/2021 04/30/2021	4,000 4,100 4,300 16,600	Amount 268.00 289.05 303.15 1,170.30	-	DUSTRIAL		
Period	Usage 0 0 0 0 0 0 0	Amount 104.00 108.00 108.00		Period 01/31/2021 02/28/2021 03/31/2021 04/30/2021 05/31/2021	4,000 4,100 4,300 16,600 3,000	Amount 268.00 289.05 303.15 1,170.30 211.50	-	DUSTRIAL		
N BASE Period 1/31/2021 2/28/2021 3/31/2021 4/30/2021 5/31/2021 Totals:	Usage 0 0 0 0 0 0 0 0 0 0 0 0 0 0 0 0 0 0 0	104.00 108.00 108.00 108.00 108.00 108.00		Period 01/31/2021 02/28/2021 03/31/2021 04/30/2021	4,000 4,100 4,300 16,600	Amount 268.00 289.05 303.15 1,170.30	-	EDUSTRIAL		

Customer History - ANN. CUSTOMER HISTORY 8.5 X 11 SELECT COLUMNS Report Dates: 01/01/2021 - 06/30/2021

Page: 1 Jul 20, 2021 09:24AM

30-6601-00

KOPECKY'S PIGGLY WIGGLY

8 COUNTY RD M-A

Account Summary:

Period	W METER	WT BASE	WTR USA	SW BASE	SW USE	Billings	Payments	Billing Adjustments	Other	Balance
12/31/2020										
01/31/2021		37.00	107.05	104.00	268,00	806.44	806.44 -			516.05
02/28/2021 03/31/2021	.5	37.00	109.45	108.00	289.05	833.89	806.44 -		74	516,05 543,50
04/30/2021	12	37.00 37.00	114.25	108.00	303.15	852.79	833.89 -	NS:		562.40
05/31/2021	161	37.00	409,45 83.05	108.00 108.00	1,170,30	2,015.14	852.79 -	(E	823	1,724.75
06/30/2021	9 (*)	37.00	95.05	108.00	211.50 246.75	729.94 777.19	2,015.14 - 729.94 -	/a		439.55
							729.94 -	-	120	486.80
Totals:		222.00	918.30	644.00	2,488.75	6,015.39	6,044.64 -		-	
								=		

Metered Services:

Period Date	Read Date	Meter ID	Begin Read	End Read	Usage	Multiplier	Amount	Status
01/31/2021	01/31/2021	8463617566	468,400	472,400	4.000	1.0000		
02/28/2021	02/28/2021	8463617566	472,400	476,500	4,100	1,0000		
03/31/2021	03/31/2021	8463617566	476,500	480,800	4,300	1,0000		
04/30/2021 05/31/2021	04/30/2021	8463617566	480,800	497,400	16,600	1,0000		
06/30/2021	05/31/2021 06/30/2021	8463617566	497,400	500,400	3,000	1.0000	iii	
00/30/2021	06/30/2021	8463617566	500,400	503,900	3,500	1.0000		
Totals:					05.500	-		
				9	35,500	1	=	

Non-Metered Services:

WT BASE

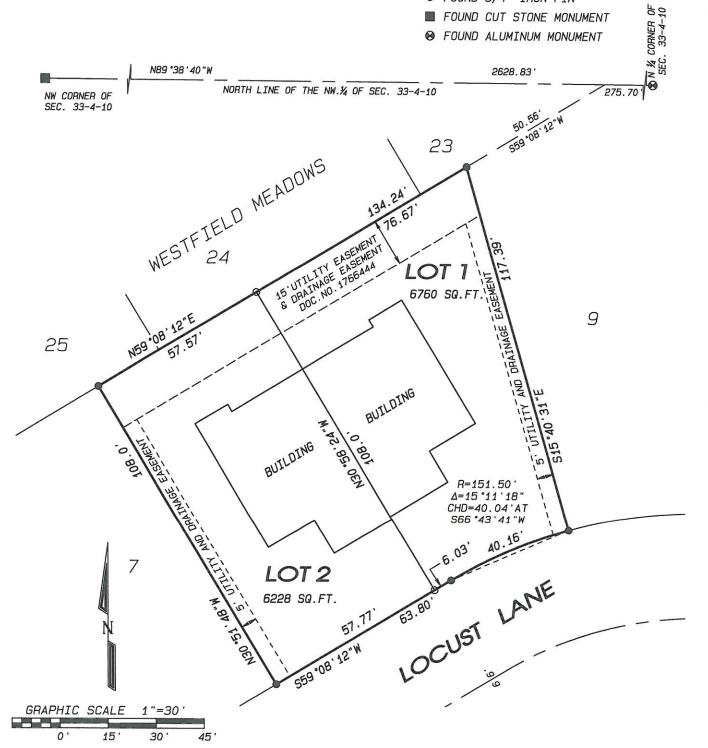
Current Rate Number: 10156 WATER - 2 INCH - INDUSTRIAL WTR USAGE Current Rate Number: 10251 WATER USAGE - INDUSTRIAL

CERTIFIED SURVEY MAP

LOT 8, STONEWOOD GROVE SUBDIVISION, AND BEING LOCATED IN THE NE 1/4 OF THE NW 1/4 OF SECTION 33, T.4N., R. 10E., OF THE 4TH P.M., CITY OF EVANSVILLE, ROCK COUNTY, WISCONSIN.

LEGEND:

- O SET IRON PIN, 3/4"x 24", 1.5 LBS./LIN.FT.
- FOUND 3/4" IRON PIN
- FOUND CUT STONE MONUMENT
- ⊗ FOUND ALUMINUM MONUMENT



NOTES:

FIELDWORK COMPLETED MAY 27, 2021.

ASSUMED S89 *38 '40 "E ALONG THE NORTH LINE OF THE NW.1/4 OF SECTION 33-4-10.

LOWEST FOUNDATION OPENING SHALL BE 905.2 OR HIGHER

Project No. 121-272 For: HURLEY HOMES SHEET 1 OF 3 SHEETS



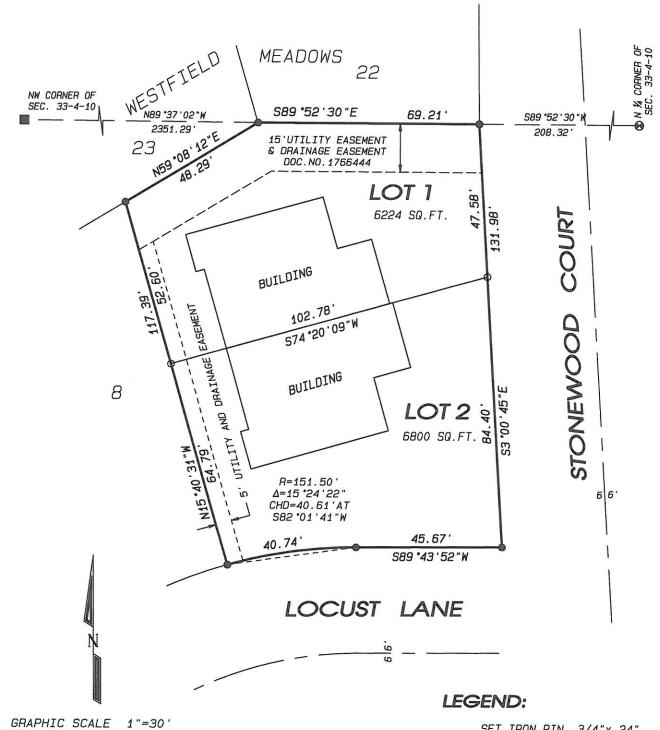
- · LAND SURVEYING
- LAND PLANNING
- · CIVIL ENGINEERING

109 W. Milwaukee St. Janesville, WI 53548 www.combssurvey.com

tel: 608 752-0575 fax: 608 752-0534

CERTIFIED SURVEY MAP

LOT 9, STONEWOOD GROVE SUBDIVISION, AND BEING LOCATED IN THE NE ¼ OF THE NW ¼ OF SECTION 33, T.4N., R. 10E., OF THE 4TH P.M., CITY OF EVANSVILLE, ROCK COUNTY, WISCONSIN.



NOTES:

FIELDWORK COMPLETED MAY 27, 2021.

15'

ASSUMED S89 *38'40"E ALONG THE NORTH LINE OF THE NW.1/4 OF SECTION 33-4-10.

LOWEST FOUNDATION OPENING SHALL BE 905.2 OR HIGHER

30

Project No. 121-274 For: HURLEY HOMES SHEET 1 OF 3 SHEETS

45

- O SET IRON PIN, 3/4"x 24", 1.5 LBS./LIN.FT.
- FOUND 3/4" IRON PIN
- FOUND CUT STONE MONUMENT
- **⊗** FOUND ALUMINUM MONUMENT



- · LAND SURVEYING
- · LAND PLANNING
- · CIVIL ENGINEERING

109 W. Milwaukee St. Janesville, WI 53548 www.combssurvey.com

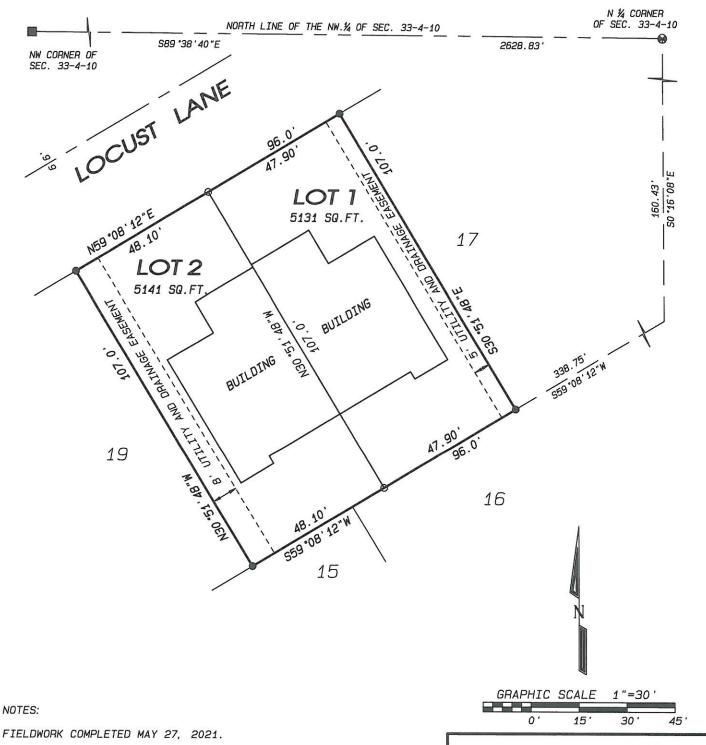
tel: 608 752-0575 fax: 608 752-0534

CERTIFIED SURVEY MAP

LOT 18, STONEWOOD GROVE SUBDIVISION, AND BEING LOCATED IN THE NE 1/4 OF THE NW 1/4 OF SECTION 33, T.4N., R. 10E., OF THE 4TH P.M., CITY OF EVANSVILLE, ROCK COUNTY, WISCONSIN.

LEGEND:

- o SET IRON PIN, 3/4"x 24", 1.5 LBS./LIN.FT.
- FOUND 3/4" IRON PIN
- FOUND CUT STONE MONUMENT
- **⊗** FOUND ALUMINUM MONUMENT



NOTES:

ASSUMED S89*38'40"E ALONG THE NORTH LINE OF THE NW.1/4 OF SECTION 33-4-10.

LOWEST FOUNDATION OPENING SHALL BE 905.2 OR HIGHER

Project No. 121-273 For: HURLEY HOMES SHEET 1 OF 3 SHEETS



- · LAND SURVEYING
- · LAND PLANNING
- · CIVIL ENGINEERING

109 W. Milwaukee St. Janesville, WI 53548 www.combssurvey.com

tel: 608 752-0575 fax: 608 752-0534

MAPLE HILL CEMETERY RULES TO POSSIBLY BE ADDRESSED

1) Prices –

I have nothing specific for this. But, we will not be able to address any price changes for another year. We do have some of the lowest prices in the area.

2) <u>Interment start times</u> –

In the past, I had a funeral that was held, beginning at 7:00 p.m. On Saturday, July 10, 2021, I had a funeral at 6:00 p.m. I believe that there needs to be a time implemented that is the latest that a funeral can begin, such as 4:00 p.m., or a significant additional cost added to the funeral if it begins after a certain time.

3) <u>Decorations without markers</u> –

Our current rules state that we allow only two decorations per marker, they must be in a pot or a vase, and they must be in 6" of the marker. But, what if there is no marker? We have several situations at the cemetery where there is no marker, for whatever reason, and yet they decorate. I have no answer at this time about whether these decorations should or should not be allowed.

4) Winter charge –

We have several situations that arise in the winter in preparing a grave for an interment. There are times when there is plenty of snow, and no frost. There are times when it is cold and there is frost with no snow, and there are times of both. Do we want to separate the winter charge so some of the charge is for snow removal, some is for frost removal when digging, and add them together if there is both? Or leave it as is?

5) Private property access from cemetery –

There are several residences on Countryside Dr. that access their backyards from the Cemetery, often times without permission. Several minor issues have arisen, such as rutting up of the cemetery grounds from maneuvering trailers and other vehicles on the grass trying to access their property.

I don't know if there is a specific rule not allowing access from the cemetery onto their private property, but I believe that there should be. I believe that this issue should be addressed.